Mainline, Side Roads, Plan and Profile





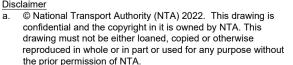


BUSCONNECTS DUBLIN CORE BUS CORRIDORS INFRASTRUCTURE WO

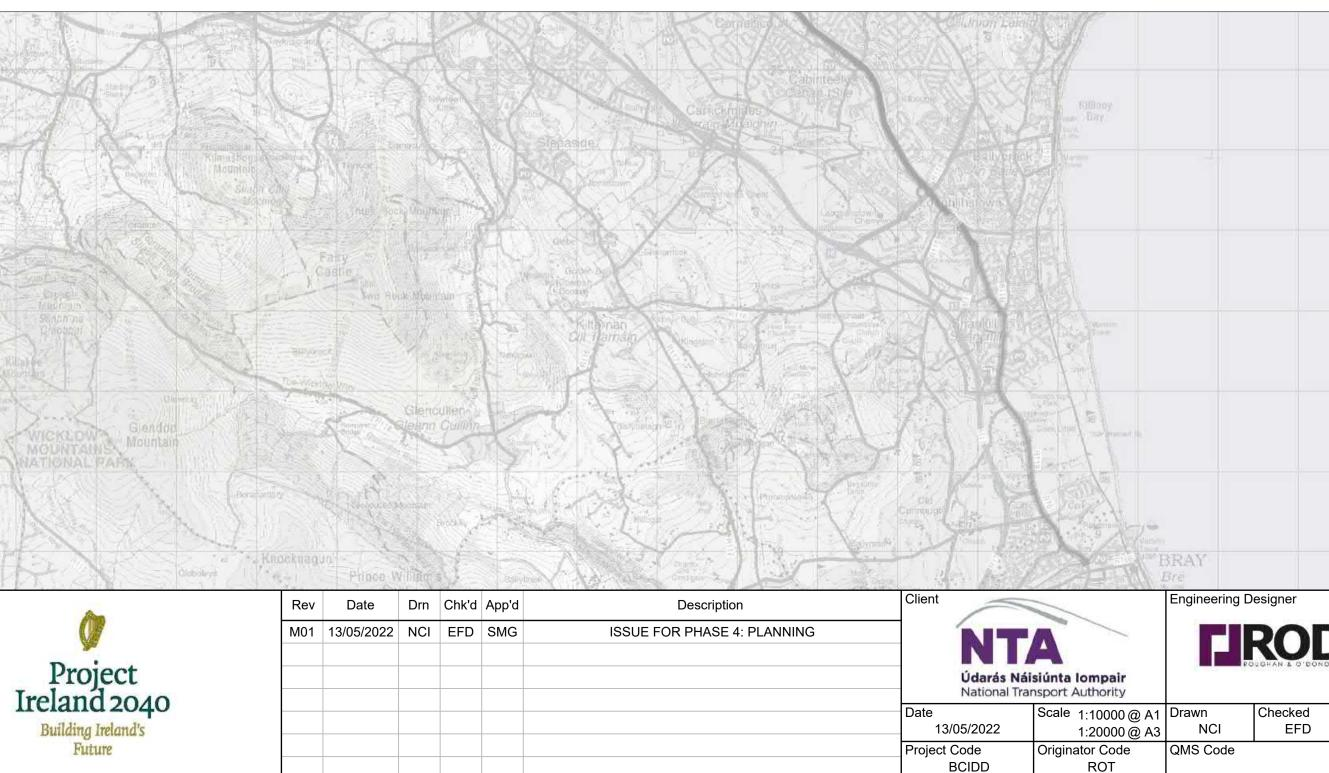
BALLYMUN / FINGLAS TO CITY CENTRE CORE BUS CORRIDOR SC

DRAWING SERIES NUMBER(S)

BCIDD-ROT-GEO_IX-0304_ML_00-DR-CR-0001 BCIDD-ROT-GEO_KP-0304_ML_00-DR-CR-0001 BCIDD-ROT-GEO_HV-0304_ML_00-DR-CR-0001 to 0031 BCIDD-ROT-GEO_HV-0304_SR_00-DR-CR-0001 to 0004



- the prior permission of NTA. This drawing is to be used for the design element identified in the titlebox. Other information shown is to be considered indicative only. The drawing is to be read in conjunction with all other relevant design drawings.
- O.S. data used for plans are printed under © Ordnance Survey Ireland Government of Ireland. All rights reserved. Licence Number 2022/OSi_NMA_180 National Transport Authority. All elevations are in metres and relate to OSi Geoid Model (OSGM15) Malin Head. All Co-ordinates are in Irish
- GPS station. d. Information concerning the position of apparatus shown on this drawing is based on drawings supplied by the utility owners and/or the utility works contractor, whilst every care has been taken in the preparation of this drawing, positions should be taken as approximate and are intended for general guidance only and no representation is made by the NTA as to the accuracy, completeness, sufficiency or otherwise of this drawing and the position of the apparatus. The information contained herein does not purport to be comprehensive or final as the apparatus is subject to being altered and/or superceded. Recipients should not rely on this information. Any liabilities are hereby expressly disclaimed.
- Transverse Mercator Grid (ITM) as defined by OSi active local e. The information contained herein has been provided by the NTA but does not purport to be comprehensive or final. Recipients should not rely on the information. Neither the NTA nor any of its directors, officers, employees, agents, stakeholders or advisers make any representation or warranty as to, or accept any liability or responsibility in relation to, the adequacy, accuracy, reasonableness or completeness of the information provided as part of this document or any matter on which the information is based (including but not limited to loss or damage arising as a result of reliance by recipients on the information or any part of it). Any liabilities are hereby expressly disclaimed.



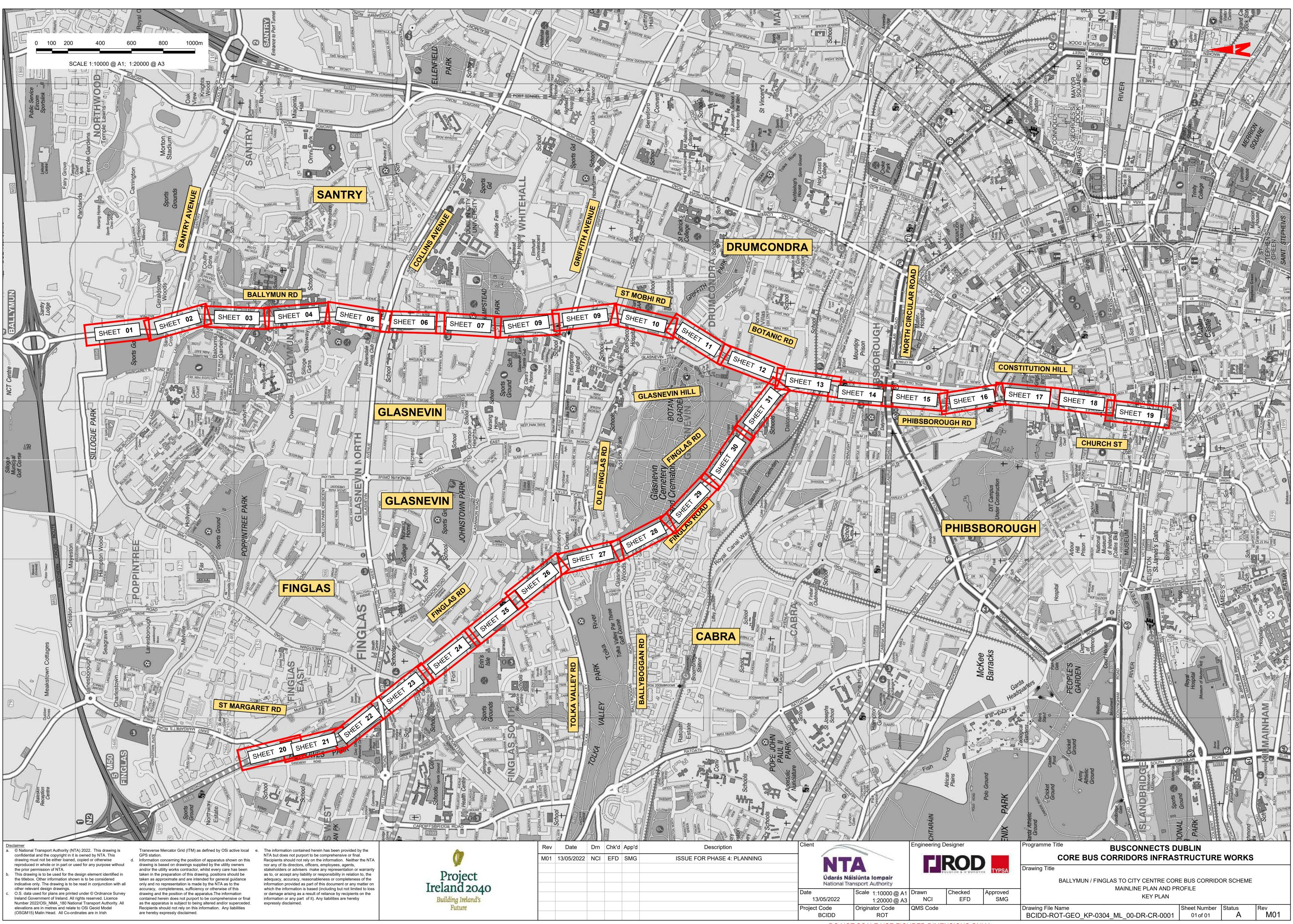


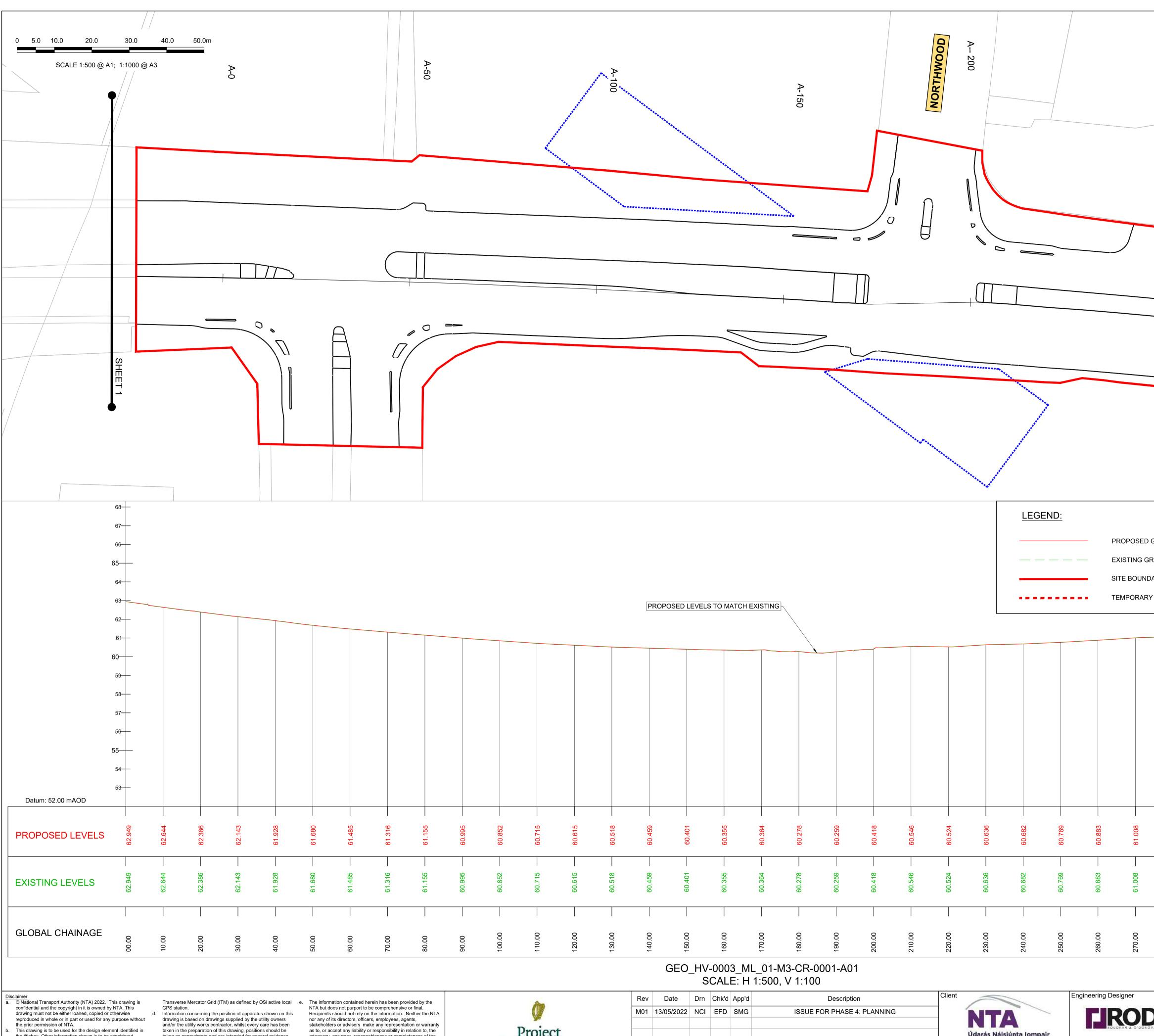
MAINLINE SIDE ROAD PLAN AND PROFILE

DRAWING SERIES DESCRIPTION

BALLYMUN / FINGLAS TO CITY CENTRE CORE BUS CORRIDOR SCHEME. MAINLINE SIDE ROAD PLAN AND PROFILE. COVER BALLYMUN / FINGLAS TO CITY CENTRE CORE BUS CORRIDOR SCHEME. MAINLINE SIDE ROAD PLAN AND PROFILE. KEY PLA BALLYMUN / FINGLAS TO CITY CENTRE CORE BUS CORRIDOR SCHEME. MAINLINE ROAD PLAN AND PROFILE. DRAWINGS. BALLYMUN / FINGLAS TO CITY CENTRE CORE BUS CORRIDOR SCHEME. SIDE ROAD PLAN AND PROFILE. DRAWINGS.

and s Sye a Mac 30	
DRł	S
CHE	ME
SHEET	
Bhreatan	CHANNEL
S.	Programme Title BUSCONNECTS DUBLIN CODE BUSC CORDIDORS INFERANCE WORKS
Approved SMG	CORE BUS CORRIDORS INFRASTRUCTURE WORKS Drawing Title BALLYMUN / FINGLAS TO CITY CENTRE CORE BUS CORRIDOR SCHEME MAINLINE SIDE ROAD PLAN AND PROFILE COVER SHEET Drawing File Name Sheet Number Status Rev
	BCIDD-ROT-GEO_IX-0304_ML_00-DR-CR-0001 01 of 01 A M01





 This drawing is to be used for the design element identified in the titlebox. Other information shown is to be considered indicative only. The drawing is to be read in conjunction with all other relevant design drawings. O.S. data used for plans are printed under © Ordnance Survey Ireland Government of Ireland. All rights reserved. Licence Number 2022/OSi_NMA_180 National Transport Authority. All elevations are in metres and relate to OSi Geoid Model (OSGM15) Malin Head. All Co-ordinates are in Irish

taken as approximate and are intended for general guidance only and no representation is made by the NTA as to the accuracy, completeness, sufficiency or otherwise of this drawing and the position of the apparatus. The information contained herein does not purport to be comprehensive or final as the apparatus is subject to being altered and/or superceded. Recipients should not rely on this information. Any liabilities are hereby expressly disclaimed.

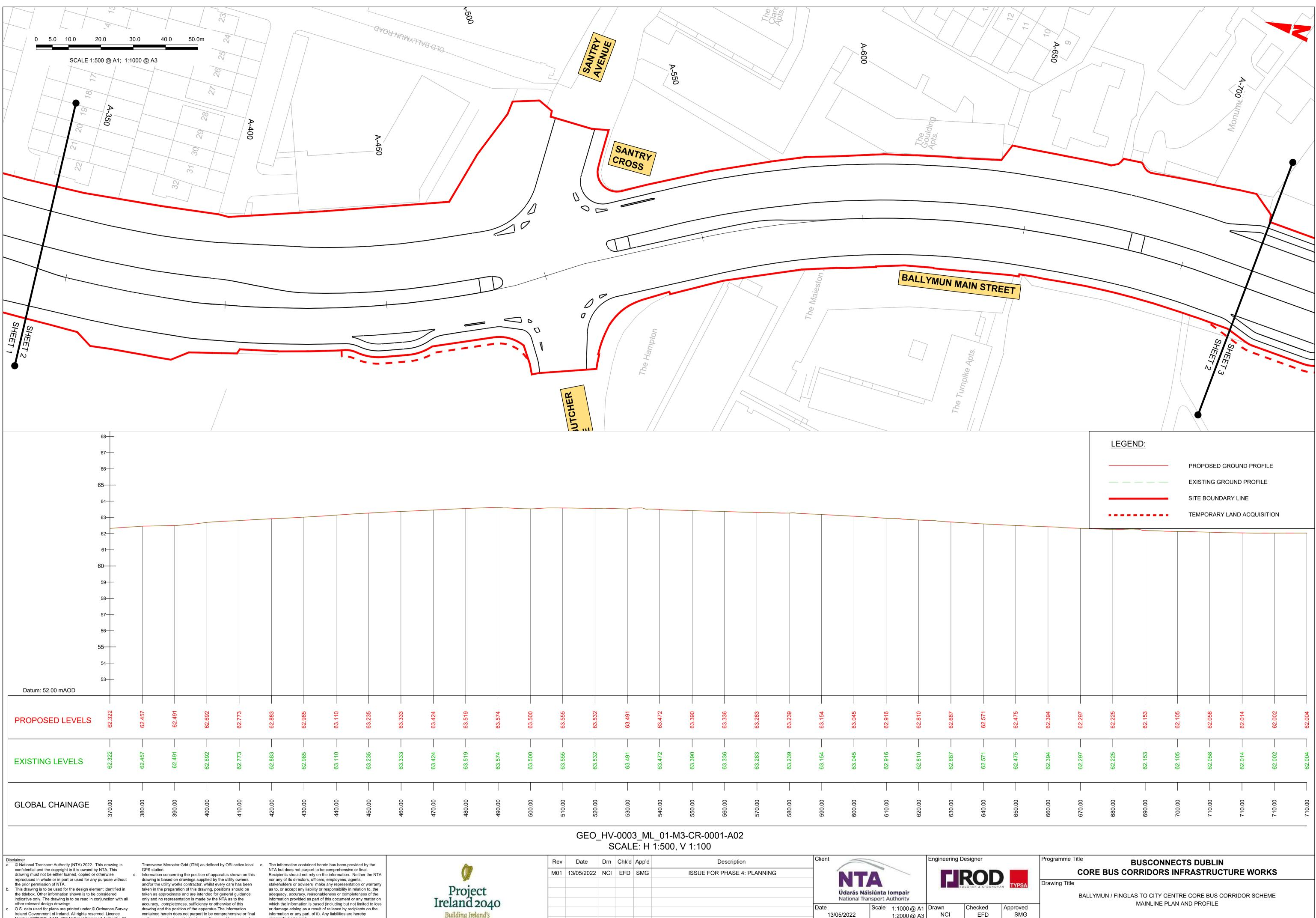
adequacy, accuracy, reasonableness or completeness of the information provided as part of this document or any matter on which the information is based (including but not limited to loss or damage arising as a result of reliance by recipients on the information or any part of it). Any liabilities are hereby expressly disclaimed.



	Rev	Date	Drn	Chk'd	App'd	Description	Client				Engineering D	lesigner	
t 040	M01	13/05/2022	NCI	EFD	SMG	ISSUE FOR PHASE 4: PLANNING		Údarás Náis National Trar					,
0 40 ďs							Date	5/2022	Scale	1:1000 @ A1 1:2000 @ A3	Drawn NCI	Checked EFD	Арр
							Project Co BC	ode IDD	Originat	tor Code ROT	QMS Code	•	•

DO NOT SCALE USE FIGURED DIMENSIONS ONLY

I GROUND PROFILE IROUND PROFILE DARY LINE Y LAND ACQUISITION			21 20 40
280.00 61.072 61.072 61.072 290.00 61.152 61.152 61.152 300.00 61.152 61.152 61.152 300.00 61.234 61.294 61.294 310.00 61.435 61.435 61.435 320.00 61.555 61.653 61.555 320.00 61.555 61.555 61.555 320.00 61.555 61.555 61.555		SHEET 1	
280.00 61.072 290.00 61.152 300.00 61.152 310.00 61.294 320.00 61.435 340.00 61.693 61.837 61.837			
280.00 61.072 290.00 61.152 300.00 61.152 310.00 61.294 320.00 61.435 340.00 61.693 61.837 61.837	6		
280.00 290.00 310.00 330.00 340.00	61.969	62.192	62.322
280.00 290.00 310.00 330.00 340.00	61.969 —	62.192 —	62.322 —
	ى 	ن س	6.
	350.00	360.00	370.00
Programme Title BUSCONNECTS DUBLIN CORE BUS CORRIDORS INFRASTRUCTUR Drawing Title BALLYMUN / FINGLAS TO CITY CENTRE CORE BUS CORRI MAINLINE PLAN AND PROFILE	RE WO	ORKS	



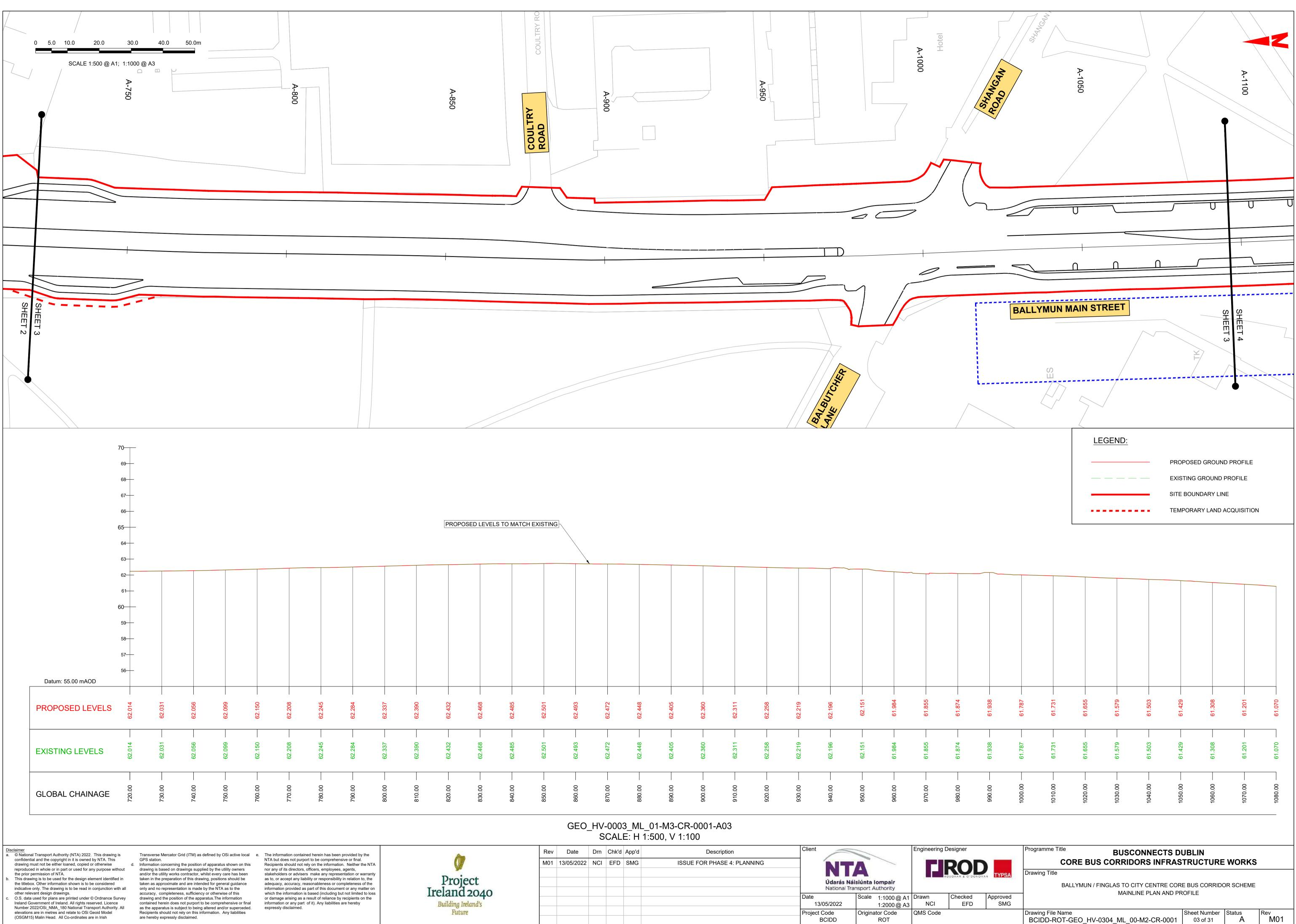
- Ireland Government of Ireland. All rights reserved. Licence Number 2022/OSi_NMA_180 National Transport Authority. All elevations are in metres and relate to OSi Geoid Model (OSGM15) Malin Head. All Co-ordinates are in Irish
- as the apparatus is subject to being altered and/or superceded. Recipients should not rely on this information. Any liabilities

expressly disclaimed.



	Rev	Date	Drn	Chk'd	App'd	Description	Client		Engineering D	esigner
	M01	13/05/2022	NCI	EFD	SMG	ISSUE FOR PHASE 4: PLANNING	NT			ROD
t 040 nd's								isiúnta lompair nsport Authority	RC	UGHAN & C'DONOVA
							Date 13/05/2022	Scale 1:1000@A1 1:2000@A3		Checked EFD
							Project Code BCIDD	Originator Code ROT	QMS Code	

DO NOT SCALE USE FIGURED DIMENSIONS ONLY



- (OSGM15) Malin Head. All Co-ordinates are in Irish



DLEVELS	TO MATCH	I EXISTING													
												~		~	
62.468 —	62.485 —	62.501 —	62.493	62.472 —	62.448 —	62.405 —	62.360	62.311 —	62.258 —	62.219 —	62.196	62.151 —	61.984 —	61.855 —	61.874 —
62.468	62.485	62.501 —	62.493	62.472 —	62.448	62.405	62.360	62.311 —	62.258	62.219	62.196	62.151 —	61.984 —	61.855	61.874
<u></u>	<u>8</u>	ğ.	Š			<u></u>	<u>8</u>				<u> </u>	ğ.		õ	<u>ن</u>
00	00	00	0	00	00	00	00	00	00	00	0	00	0	00	
830.00	840.00	850.00	860.00	870.00	880.00	890.00	00.006	910.00	920.00	930.00	940.00	950.00	960.00	970.00	980.00

			-	••••							
	Rev	Date	Drn	Chk'd	App'd	Description	Client			Engineering D	esigner
ct 2040 md's	M01	13/05/2022	NCI	EFD	SMG	ISSUE FOR PHASE 4: PLANNING			Siúnta Iompair		
							Date		Scale 1:1000@A1 1:2000@A3		Checked EFD
							Project C B(ode CIDD	Originator Code ROT	QMS Code	



- Disclaimer a. © National Transport Authority (NTA) 2022. This drawing is confidential and the copyright in it is owned by NTA. This drawing must not be either loaned, copied or otherwise
- reproduced in whole or in part or used for any purpose without the prior permission of NTA. This drawing is to be used for the design element identified in
- the titlebox. Other information shown is to be considered indicative only. The drawing is to be read in conjunction with all other relevant design drawings.
- O.S. data used for plans are printed under © Ordnance Survey Ireland Government of Ireland. All rights reserved. Licence Number 2022/OSi_NMA_180 National Transport Authority. All elevations are in metres and relate to OSi Geoid Model (OSGM15) Malin Head. All Co-ordinates are in Irish
- GPS station. d. Information concerning the position of apparatus shown on this drawing is based on drawings supplied by the utility owners and/or the utility works contractor, whilst every care has been taken in the preparation of this drawing, positions should be taken as approximate and are intended for general guidance only and no representation is made by the NTA as to the accuracy, completeness, sufficiency or otherwise of this drawing and the position of the apparatus. The information contained herein does not purport to be comprehensive or final as the apparatus is subject to being altered and/or superceded. Recipients should not rely on this information. Any liabilities

Transverse Mercator Grid (ITM) as defined by OSi active local e. The information contained herein has been provided by the NTA but does not purport to be comprehensive or final. Recipients should not rely on the information. Neither the NTA nor any of its directors, officers, employees, agents, stakeholders or advisers make any representation or warranty as to, or accept any liability or responsibility in relation to, the adequacy, accuracy, reasonableness or completeness of the information provided as part of this document or any matter on which the information is based (including but not limited to loss or damage arising as a result of reliance by recipients on the information or any part of it). Any liabilities are hereby expressly disclaimed.



																	-
																	1
																	1
																	L
																	1
	~					, 	, N	, ,		+ .	 .	ŝ					~
59.84/	59 773	50 675		800.80	59.492 50.450		707.80	59.129		59.044	58.964	58.873	58.767 58.67 58.655	50 000000 58 530	58.412	58 283	Ś
59.	20				20. 20.		0.00	20.	ກີ່ ເ	00.	200	29	g g				þ
_								-									~
																	ł
-	97	o y	0 0	2 2	<u>N</u> c	2 9	N I	ດ	2 •	4	4	က	<u>ь</u> ч	2 g	2 0	1 <u>c</u>	2
29.84/	59 773	50 675	· · · · ·	800.80	59.492 50.450	4. C	707.60	59.129	5. 6	59 .044	58.964	58.873	58.767 58.675 58.655	50 530 58 530	58.412	58 783	-
2C	05			20 C	26	20 E	<u> </u>	20	n i	20 20	28	28	90 90 90 90 90 90 90 90 90 90 90 90 90 9	3 2	3 8		5
Г					1										T		Ē
	ļ	l			1							1		l		I	l
3	G	8 8	3 8	3	8 8	3 8	3	8 8	3 8	3	8	8	8 8	8 8	3 8	8 8	2
1200.00	10				40. 7			20.		d.	00	0.	20.		, t č.		20
Ž	1210.00			Ň	1240.00 1250.00	00.0021		1270.00		00.0621	1300.00	1310.00	1320.00		1350.00		Ś

GEO_HV-0003_ML_01-M3-CR-0001-A04 SCALE: H 1:500, V 1:100

	Rev	Date	Drn	Chl	<'d A	op'd	Description	Client			Engineering	Designer		Programme Title BUSCONNECTS DUBLIN
Ct 2040 and's	M01	13/05/202	2 NC	EF	DS	MG	ISSUE FOR PHASE 4: PLANNING		NT			ROI		CORE BUS CORRIDORS INFRASTRUCTURE WORKS
									Údarás Nái	siúnta lompair nsport Authority		ROUGHAN & O'DONG	TYPSA	Drawing Title BALLYMUN / FINGLAS TO CITY CENTRE CORE BUS CORRIDOR SCHEME
								Date 13/05	5/2022	Scale 1:1000@A1 1:2000@A3		Checked EFD	Approved SMG	MAINLINE PLAN AND PROFILE
								Project Co BC	ode CIDD	Originator Code ROT	QMS Code	·	·	Drawing File Name BCIDD-ROT-GEO HV-0304 ML 00-M2-CR-0001 04 of 31 A MC



- Disclaimer a. © National Transport Authority (NTA) 2022. This drawing is confidential and the copyright in it is owned by NTA. This drawing must not be either loaned, copied or otherwise
- reproduced in whole or in part or used for any purpose without the prior permission of NTA.
- This drawing is to be used for the design element identified in the titlebox. Other information shown is to be considered indicative only. The drawing is to be read in conjunction with all other relevant design drawings.
- O.S. data used for plans are printed under © Ordnance Survey Ireland Government of Ireland. All rights reserved. Licence Number 2022/OSi_NMA_180 National Transport Authority. All elevations are in metres and relate to OSi Geoid Model (OSGM15) Malin Head. All Co-ordinates are in Irish
- GPS station. d. Information concerning the position of apparatus shown on this drawing is based on drawings supplied by the utility owners and/or the utility works contractor, whilst every care has been taken in the preparation of this drawing, positions should be taken as approximate and are intended for general guidance only and no representation is made by the NTA as to the accuracy, completeness, sufficiency or otherwise of this drawing and the position of the apparatus. The information contained herein does not purport to be comprehensive or final as the apparatus is subject to being altered and/or superceded. Recipients should not rely on this information. Any liabilities

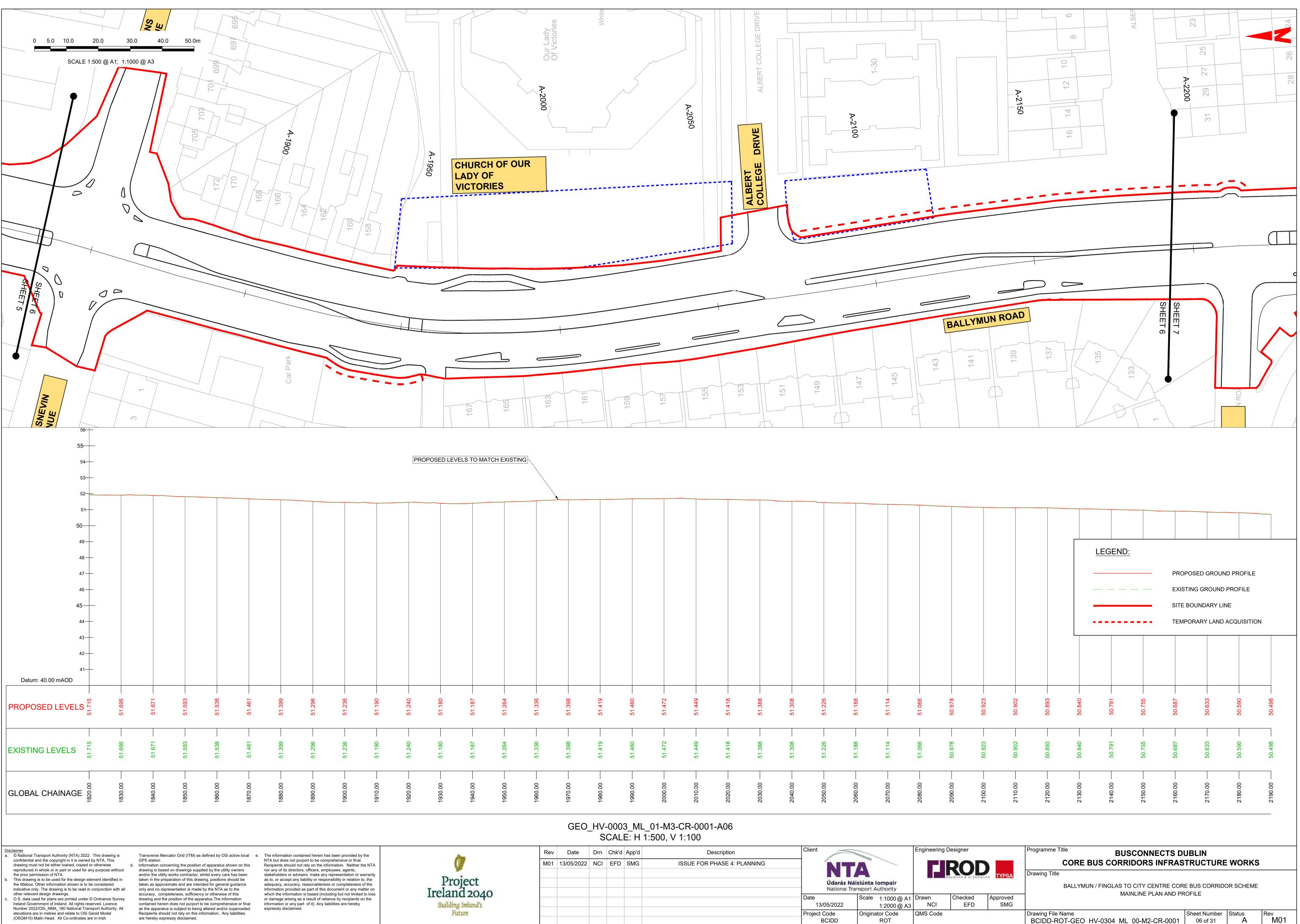
Transverse Mercator Grid (ITM) as defined by OSi active local e. The information contained herein has been provided by the NTA but does not purport to be comprehensive or final. Recipients should not rely on the information. Neither the NTA nor any of its directors, officers, employees, agents, stakeholders or advisers make any representation or warranty as to, or accept any liability or responsibility in relation to, the adequacy, accuracy, reasonableness or completeness of the information provided as part of this document or any matter on which the information is based (including but not limited to loss or damage arising as a result of reliance by recipients on the information or any part of it). Any liabilities are hereby expressly disclaimed.



GEO_HV-0003_ML_01-M3-CR-0001-A05 SCALE: H 1:500, V 1:100

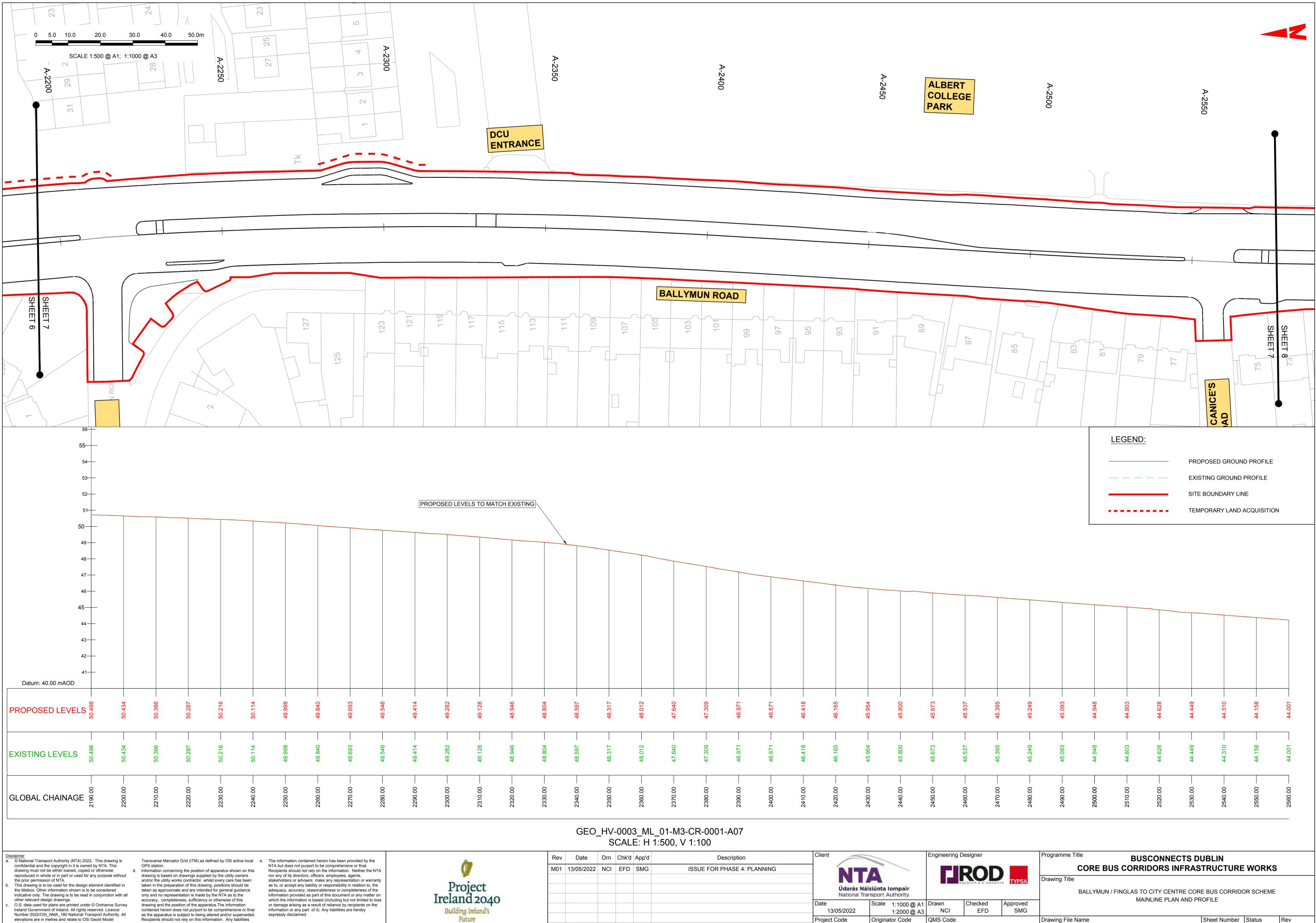
	Rev	Date	Drn	Chk'd	App'd	Description	Client			Engineering D	Designer		Programme Title BUSCONNECTS I	DUBLIN		
	M01	13/05/2022	NCI	EFD	SMG	ISSUE FOR PHASE 4: PLANNING		NIT			DOD		CORE BUS CORRIDORS INFRA	STRUCTURE	WORKS	S
ct 2040 md's									siúnta lompair nsport Authority		DUGHAN & O'DONOV	AN TYPSA	Drawing Title BALLYMUN / FINGLAS TO CITY CENTRE CC MAINLINE PLAN AND F		R SCHEME	E
							Date 13/	05/2022	Scale 1:1000@A1 1:2000@A3	Drawn NCI	Checked EFD	Approved SMG		KOFILE		
							Project (B	Code SCIDD	Originator Code ROT	QMS Code	•		Drawing File Name BCIDD-ROT-GEO_HV-0304_ML_00-M2-CR-0001	Sheet Number 05 of 31	Status A	Rev M0

~			~			<u> </u>			1	
268	446	35(238	142	030	96	84(807	716	
52.568	52.449	52.359	52.238	52.142	52.029	51.961	51.846	51.804	51.715	
68	49	29	38	42	29	61	46	04	51.715	
52.568	52.449	52.359	52.238	52.142	52.029	51.961	51.846	51.804	1.7	
Ω.	2 2	2	2J	2J	2 L	Ŋ	C)	Ω.	2	
8	0	8	8	8	8	8	8	8	8	
<u>0</u> .0	0.04	20.0	0.0	0.0	30.0	90.0	0.0	10.0	50.0	
1730.00	1740.00	1750.00	1760.00	1770.00	1780.00	1790.00	1800.00	1810.00	1820.00	





			-	•••								
	Rev	Date	Drn	Chk'd	App'd	Description	Client				Engineering D	esigner
ct 2040	M01	13/05/2022	NCI	EFD	SMG	ISSUE FOR PHASE 4: PLANNING		arás Náisi			RO	
2040 and's							Date 13/05/20	5	Scale 1	:1000 @ A1 :2000 @ A3		Checked EFD
n an							Project Code BCIDI		Originator		QMS Code	



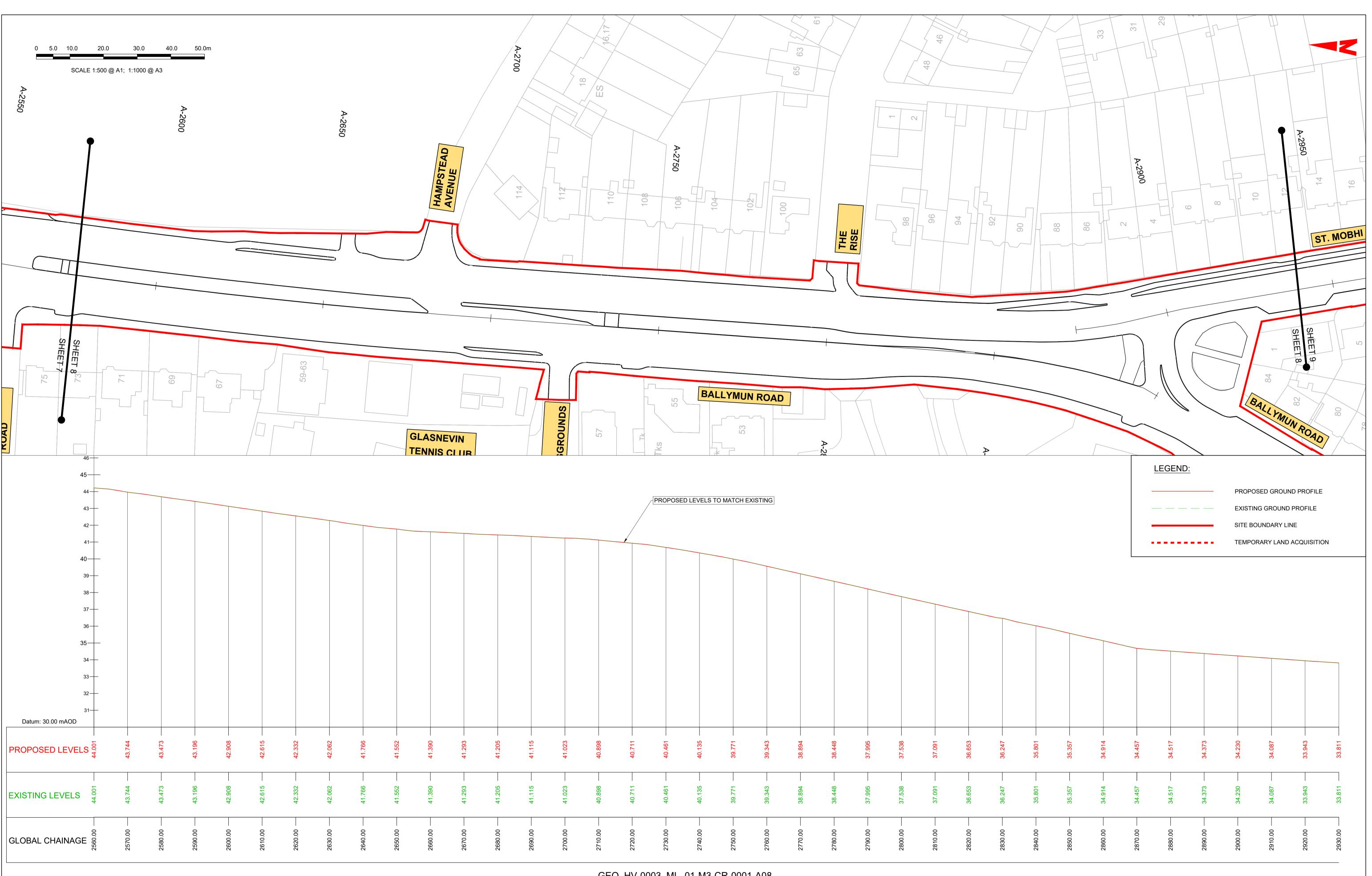
- elevations are in metres and relate to OSi Geoid Model (OSGM15) Malin Head. All Co-ordinates are in Irish

Recipients should not rely on this information. Any liabilities are hereby expressly disclaimed.



				BA	LLYMU	IN ROA	D							
115	113	109	107	105	103	101	66	26	6	03	6	68	8	

			0		<u> </u>	1.000, 1 1.100						
	Rev	Date	Drn	Chk'd	App'd	Description	Client				Engineering D	esigner
ct	M01	13/05/2022	NCI	EFD	SMG	ISSUE FOR PHASE 4: PLANNING		Údarás Náis National Trar				
2040 and's							Date 13	/05/2022	Scale	1:1000@A1 1:2000@A3		Checked EFD
							Project	Code BCIDD	Origina	ator Code ROT	QMS Code	



- <u>Disclaimer</u> a. © National Transport Authority (NTA) 2022. This drawing is confidential and the copyright in it is owned by NTA. This drawing must not be either loaned, copied or otherwise
- reproduced in whole or in part or used for any purpose without the prior permission of NTA.
- This drawing is to be used for the design element identified in the titlebox. Other information shown is to be considered indicative only. The drawing is to be read in conjunction with all other relevant design drawings.
- O.S. data used for plans are printed under © Ordnance Survey Ireland Government of Ireland. All rights reserved. Licence Number 2022/OSi_NMA_180 National Transport Authority. All elevations are in metres and relate to OSi Geoid Model (OSGM15) Malin Head. All Co-ordinates are in Irish
- GPS station. d. Information concerning the position of apparatus shown on this drawing is based on drawings supplied by the utility owners and/or the utility works contractor, whilst every care has been taken in the preparation of this drawing, positions should be taken as approximate and are intended for general guidance only and no representation is made by the NTA as to the accuracy, completeness, sufficiency or otherwise of this drawing and the position of the apparatus. The information contained herein does not purport to be comprehensive or final as the apparatus is subject to being altered and/or superceded. Recipients should not rely on this information. Any liabilities

Transverse Mercator Grid (ITM) as defined by OSi active local e. The information contained herein has been provided by the

NTA but does not purport to be comprehensive or final. Recipients should not rely on the information. Neither the NTA nor any of its directors, officers, employees, agents, stakeholders or advisers make any representation or warranty as to, or accept any liability or responsibility in relation to, the adequacy, accuracy, reasonableness or completeness of the information provided as part of this document or any matter on which the information is based (including but not limited to loss

or damage arising as a result of reliance by recipients on the

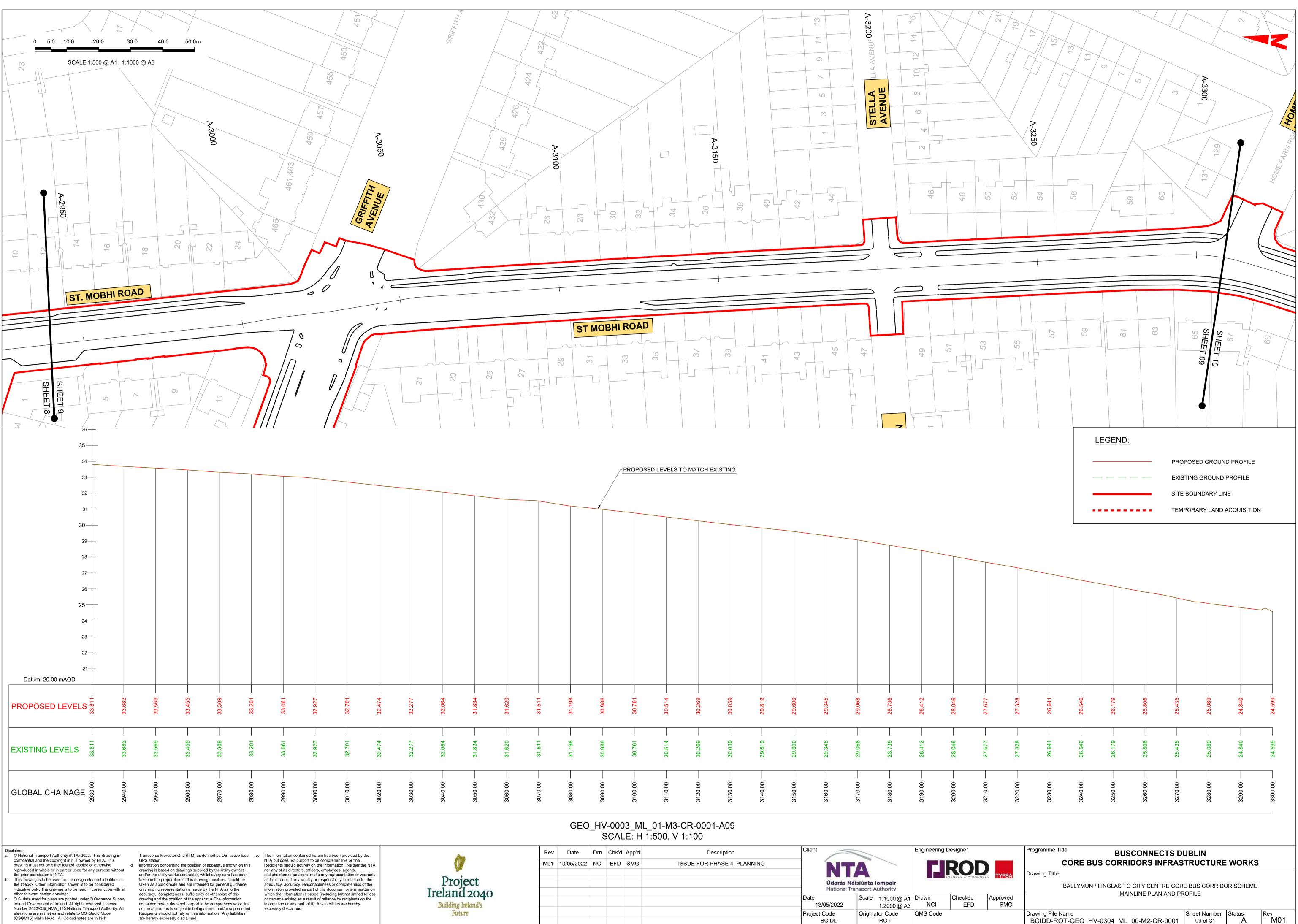
information or any part of it). Any liabilities are hereby

expressly disclaimed.



GEO_HV-0003_ML_01-M3-CR-0001-A08 SCALE: H 1:500, V 1:100

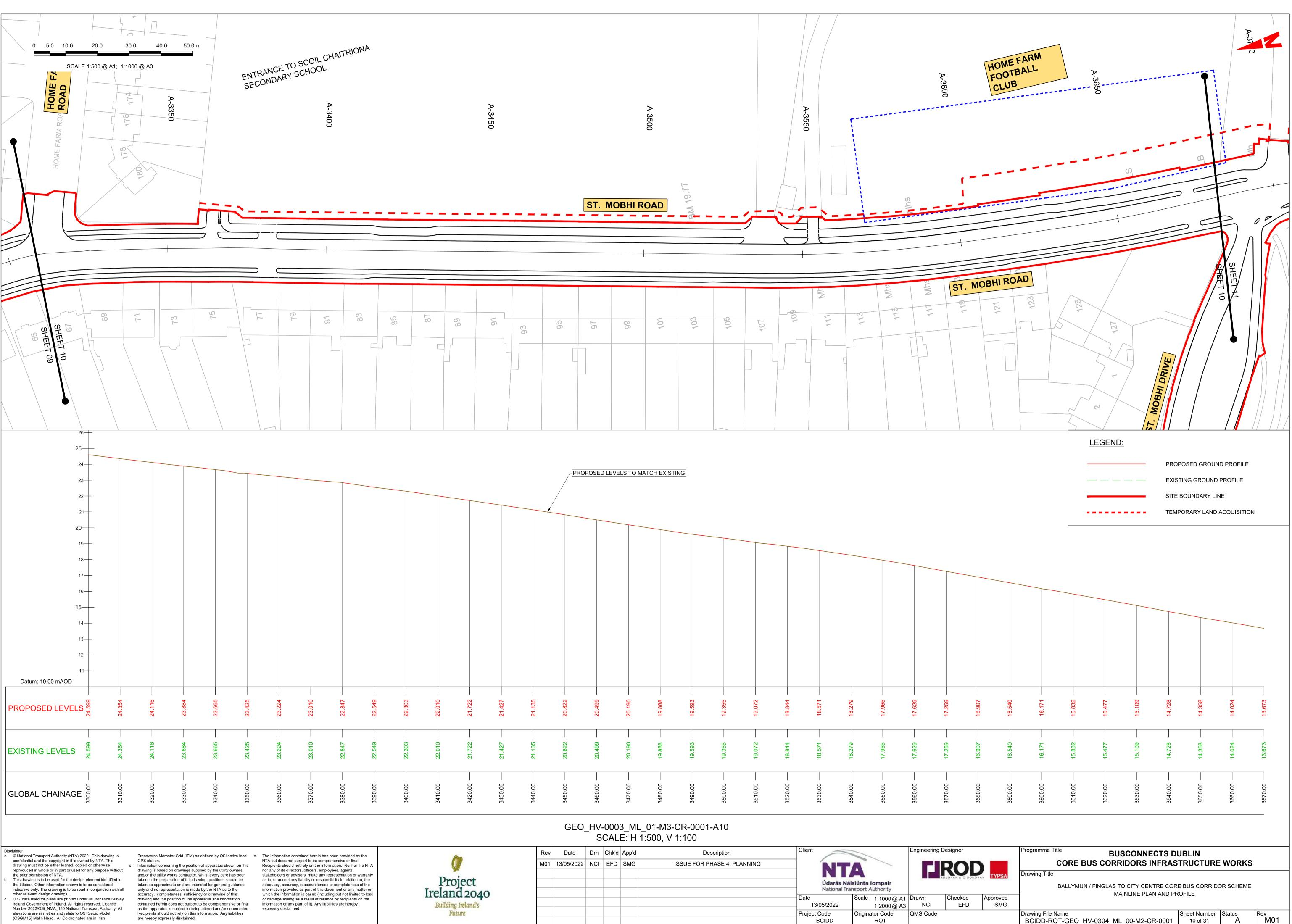
	Rev	Date	Drn	Chk	k'd A	۰pp'd	Description	Client			Engineering [Designer		Programme Title BUSCONNECTS	DUBLIN		
	M01 13	3/05/2022	NCI	EF	D S	MG	ISSUE FOR PHASE 4: PL	ANNING	NT			ROI			ASTRUCTURE	WORKS	;
									Údarás Nái	siúnta lompair nsport Authority	R	OUGHAN & C'DONG	VAN TYPSA	Drawing Title BALLYMUN / FINGLAS TO CITY CENTRE C)R SCHEME	•
)								Date	13/05/2022	Scale 1:1000@A1 1:2000@A3		Checked EFD	Approved SMG	MAINLINE PLAN AND	PROFILE		
								Projec	ct Code BCIDD	Originator Code ROT	QMS Code	•		Drawing File Name BCIDD-ROT-GEO HV-0304 ML 00-M2-CR-000	Sheet Number 1 08 of 31	Status A	Rev M(





|--|

	Rev	Date	Drn	Chk'd	App'd	Description	Client				Engineering D	esigner
ct	M01	13/05/2022	NCI	EFD	SMG	ISSUE FOR PHASE 4: PLANNING		NT/ Údarás Náis				
2040 and's							Date	National Tran	Scale	1:1000 @ A1 1:2000 @ A3		Checked EFD
							Project C B	ode CIDD	Origina	ator Code ROT	QMS Code	





			-	•••						
	Rev	Date	Drn	Chk'd	App'd	Description	Client		Engineering D	esigner
ct	M01	13/05/2022	NCI	EFD	SMG	ISSUE FOR PHASE 4: PLANNING		áisiúnta Iompair ransport Authority		
2040 and's							Date 13/05/2022	Scale 1:1000 @ A1 1:2000 @ A3		Checked EFD
							Project Code BCIDD	Originator Code ROT	QMS Code	



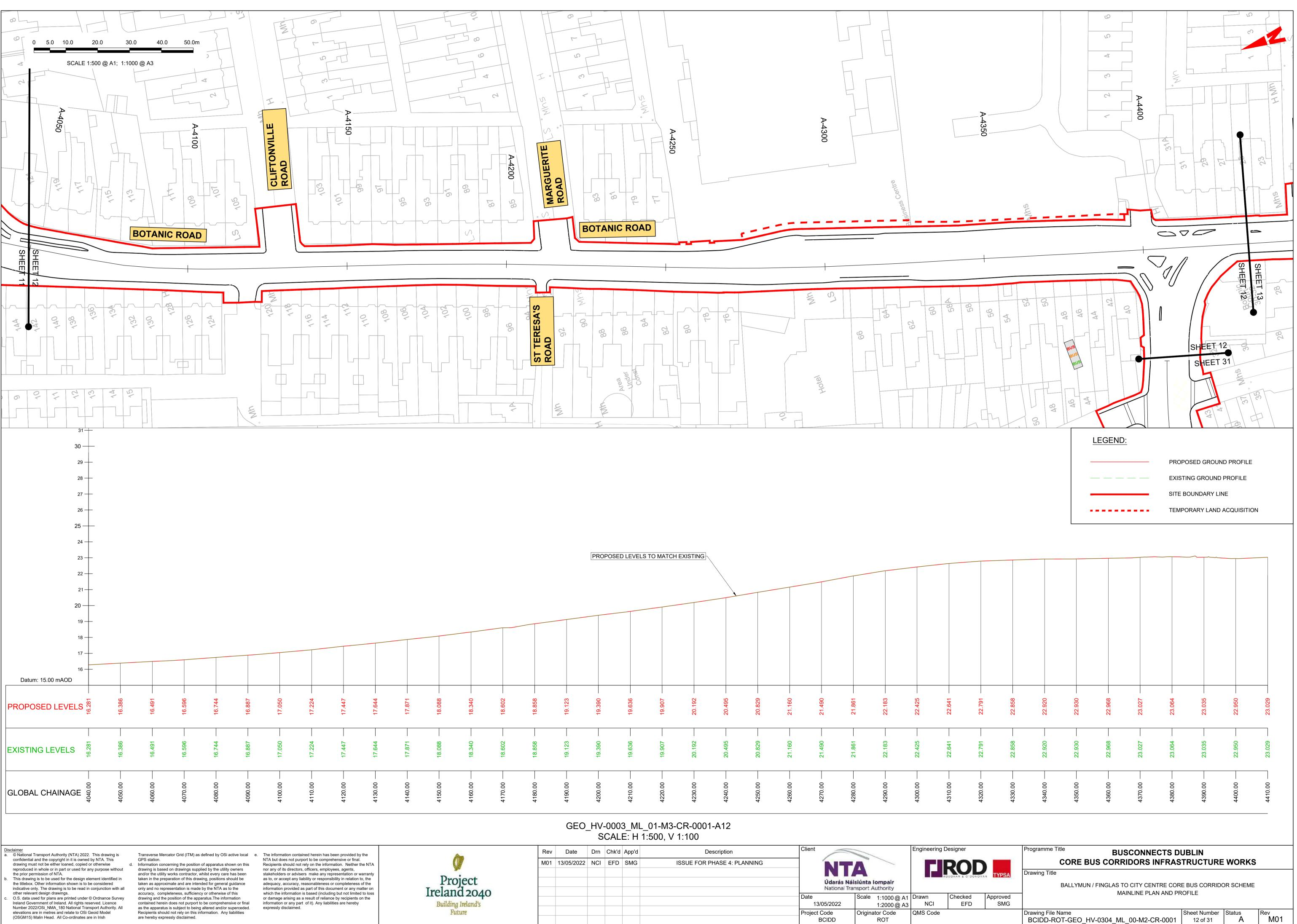
- Ireland Government of Ireland. All rights reserved. Licence Number 2022/OSi_NMA_180 National Transport Authority. All elevations are in metres and relate to OSi Geoid Model (OSGM15) Malin Head. All Co-ordinates are in Irish
- contained herein does not purport to be comprehensive or final as the apparatus is subject to being altered and/or superceded. Recipients should not rely on this information. Any liabilities

or damage arising as a result of reliance by recipients on the information or any part of it). Any liabilities are hereby expressly disclaimed.



					PROP	OSED LEVE	LS TO MATC	CH EXISTING								
0.0.0	10.283	10.562	10.788	11.013	11.236	11.459	11.682	11.853	12.039	12.341	12.653	12.981	13.294 —	13.592	13.877 —	14.149
0.00	10.283	10.562	10.788	11.013	11.236	11.459	11.682	11.853	12.039	12.341	12.653	12.981	13.294	13.592	13.877 —	14.149
00.0810	3800.00	3810.00 —	3820.00	3830.00	3840.00	3850.00	3860.00	3870.00	3880.00	3890.00	3900.00	3910.00	3920.00	3930.00	3940.00	3950.00

		U			1.000, 1 1.100						
Rev	Date	Drn	Chk'd	App'd	Description	Client				Engineering D	esigner
M01 1	13/05/2022	NCI	EFD	SMG	ISSUE FOR PHASE 4: PLANNING	_	NT/				ROD
ct						_	Údarás Náis National Tran			RO	UGHAN & C'DONOVA
2040 and's						Date 13	/05/2022	Scale	1:1000 @ A1 1:2000 @ A3		Checked EFD
						Project I	Code 3CIDD	Origina	tor Code ROT	QMS Code	



- (OSGM15) Malin Head. All Co-ordinates are in Irish
- are hereby expressly disclaimed.

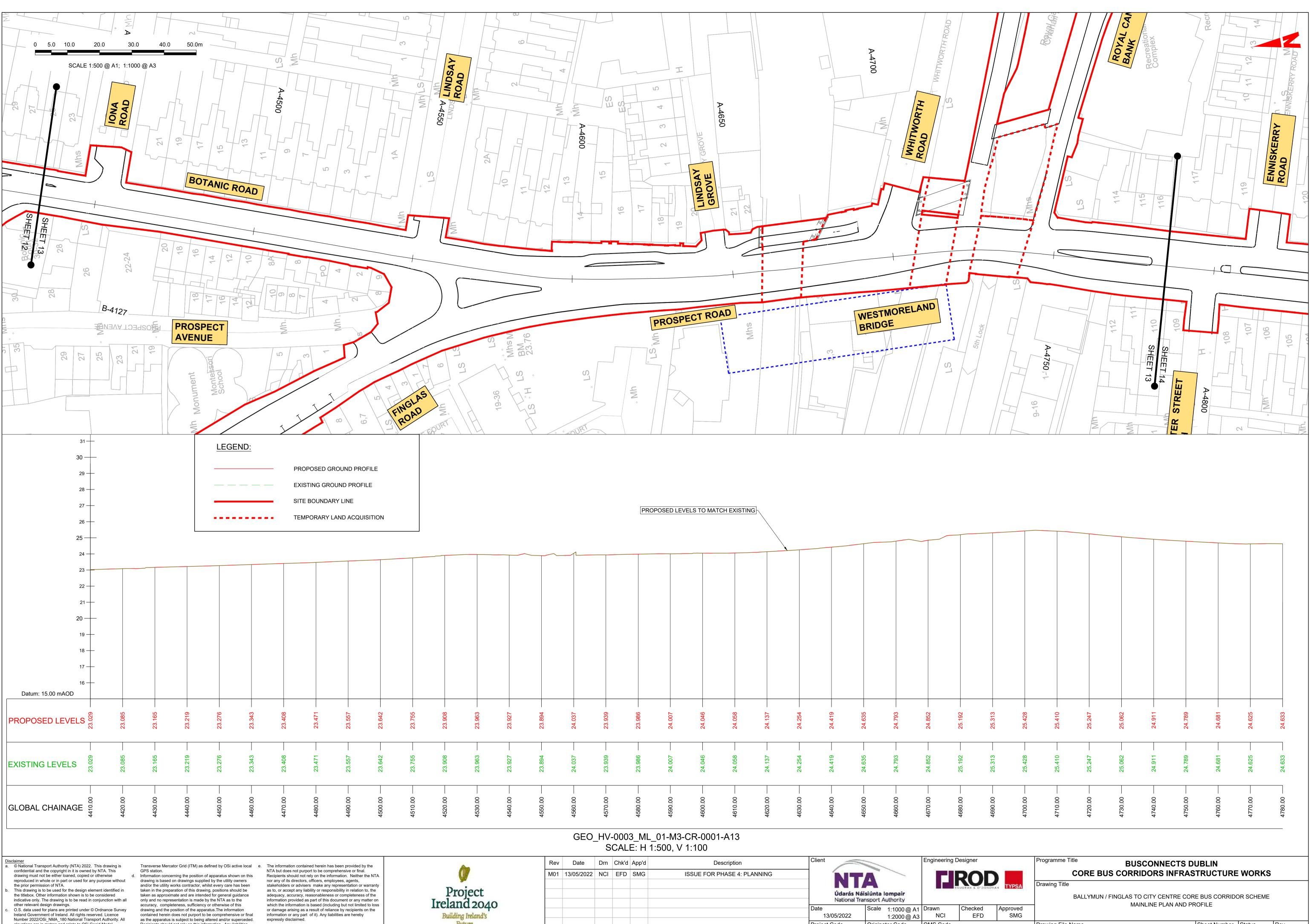


			[PROPOSED	LEVELS TC	MATCH EX										
0	18.602	18.858	19.123 —	19.390	19.636	19.907	20.192	20.495	20.829	21.160 —	21.490	21.861 —	22.183 —	22.425 —	22.641	22.791 —
2	18.602	18.858	19.123	19.390	19.636	19.907	20.192	20.495	20.829	21.160 —	21.490	21.861 —	22.183 —	22.425	22.641	22.791
00000 t	4170.00	4180.00	4190.00	4200.00	4210.00 —	4220.00 —	4230.00	4240.00	4250.00	4260.00	4270.00	4280.00	4290.00	4300.00	4310.00 —	4320.00

			-	•••								
	Rev	Date	Drn	Chk'd	App'd	Description	Client		/		Engineering D	esigner
	M01	13/05/2022	NCI	EFD	SMG	ISSUE FOR PHASE 4: PLANNING	_	NT/				ROD
ct 2040							_	Údarás Náis National Tran			RO	UGHAN & C'DONOV
and's							Date 13/0	05/2022	Scale	1:1000@A1 1:2000@A3	Drawn NCI	Checked EFD
							Project C B	Code ICIDD	Origina	ator Code ROT	QMS Code	

12 of 31

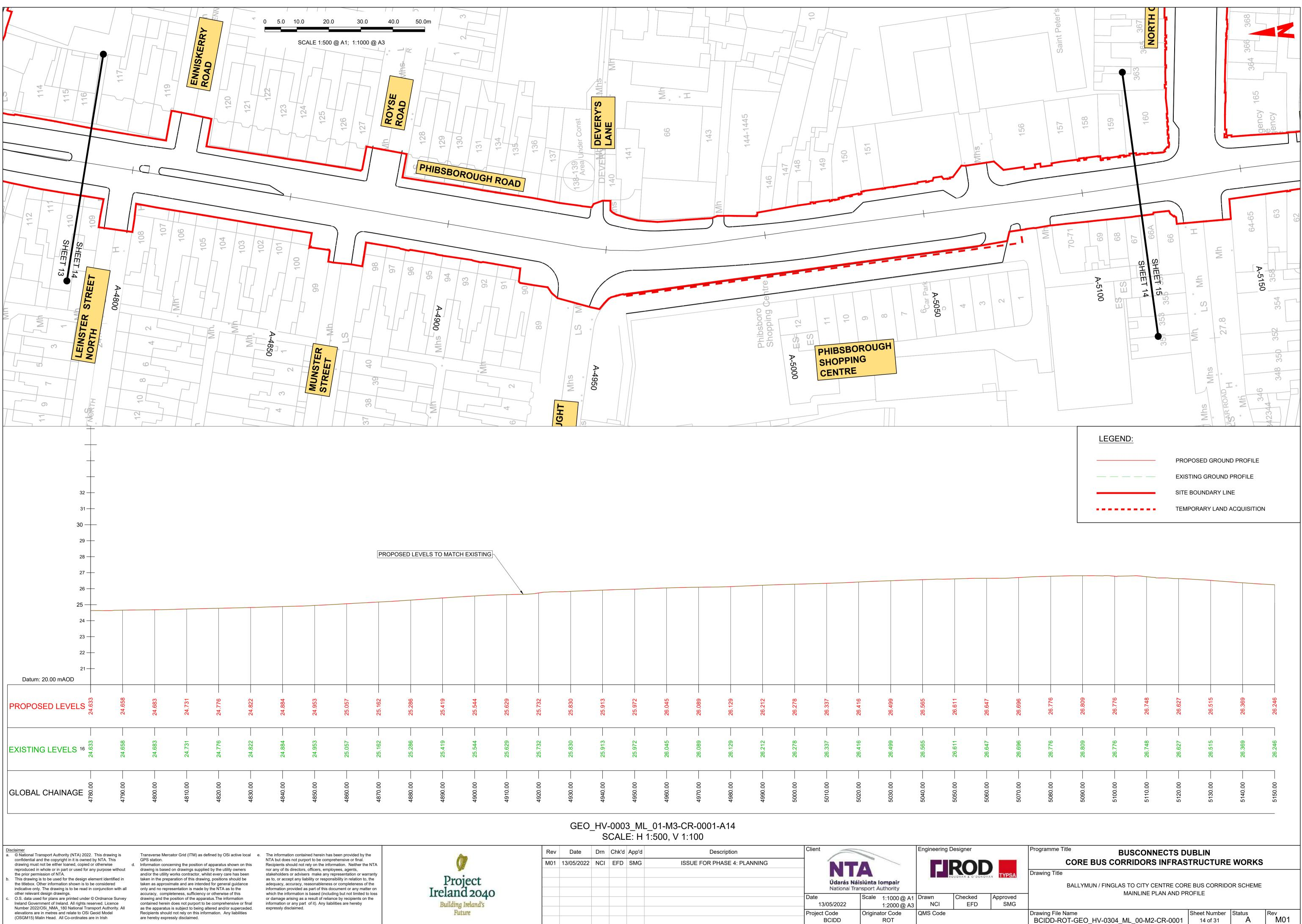
Α



- elevations are in metres and relate to OSi Geoid Model (OSGM15) Malin Head. All Co-ordinates are in Irish
- Recipients should not rely on this information. Any liabilities



	Rev	Date	Drn	Chk'd	App'd	Description	Client				Engineering D	esigner
t	M01	13/05/2022	NCI	EFD	SMG	ISSUE FOR PHASE 4: PLANNING		Údarás Nái	A	ompair	R	
040 nd's							Date 13/(National Tran				Checked EFD
							Project C B	Code CIDD	Origina	-	QMS Code	



- (OSGM15) Malin Head. All Co-ordinates are in Irish



STING																
•	о О	8	0			2 2	0	о О	5							2
	25.629	25.732	25.830	25.913	25.972	26.045	26.089	26.129	26.212	26.278	26.337	26.416	26.499	26.565	26.611	26.647
	25.629 —	25.732 —	25.830 —	25.913 —	25.972 —	26.045	26.089	26.129 —	26.212 —	26.278 —	26.337 —	26.416 —	26.499 —	26.565	26.611 —	26.647 —
2	00.	00.	00.	00.	00.	00.	00.	00.	00.	00.	00.	00.	00.	00.	00.	00.
	4910.00	4920.00	4930.00	4940.00	4950.00	4960.00	4970.00	4980.00	4990.00	5000.00	5010.00	5020.00	5030.00	5040.00	5050.00	5060.00

			U		<u> </u>	1.000, 1 1.100					
	Rev	Date	Drn	Chk'd	App'd	Description	Client			Engineering D	esigner
ct 2040	M01	13/05/2022	NCI	EFD	SMG	ISSUE FOR PHASE 4: PLANNING	-		siúnta lompair nsport Authority	RO	
and's							Date 13/	/05/2022	Scale 1:1000@A1 1:2000@A3		Checked EFD
							Project E	Code BCIDD	Originator Code ROT	QMS Code	



- <u>Disclaimer</u> a. © National Transport Authority (NTA) 2022. This drawing is confidential and the copyright in it is owned by NTA. This drawing must not be either loaned, copied or otherwise
- reproduced in whole or in part or used for any purpose without the prior permission of NTA.
- a. This drawing is to be used for the design element identified in the titlebox. Other information shown is to be considered indicative only. The drawing is to be read in conjunction with all other relevant design drawings.
- O.S. data used for plans are printed under © Ordnance Survey Ireland Government of Ireland. All rights reserved. Licence Number 2022/OSi_NMA_180 National Transport Authority. All elevations are in metres and relate to OSi Geoid Model (OSGM15) Malin Head. All Co-ordinates are in Irish
- GPS station. d. Information concerning the position of apparatus shown on this drawing is based on drawings supplied by the utility owners and/or the utility works contractor, whilst every care has been taken in the preparation of this drawing, positions should be taken as approximate and are intended for general guidance only and no representation is made by the NTA as to the accuracy, completeness, sufficiency or otherwise of this drawing and the position of the apparatus. The information contained herein does not purport to be comprehensive or final as the apparatus is subject to being altered and/or superceded. Recipients should not rely on this information. Any liabilities are hereby expressly disclaimed.

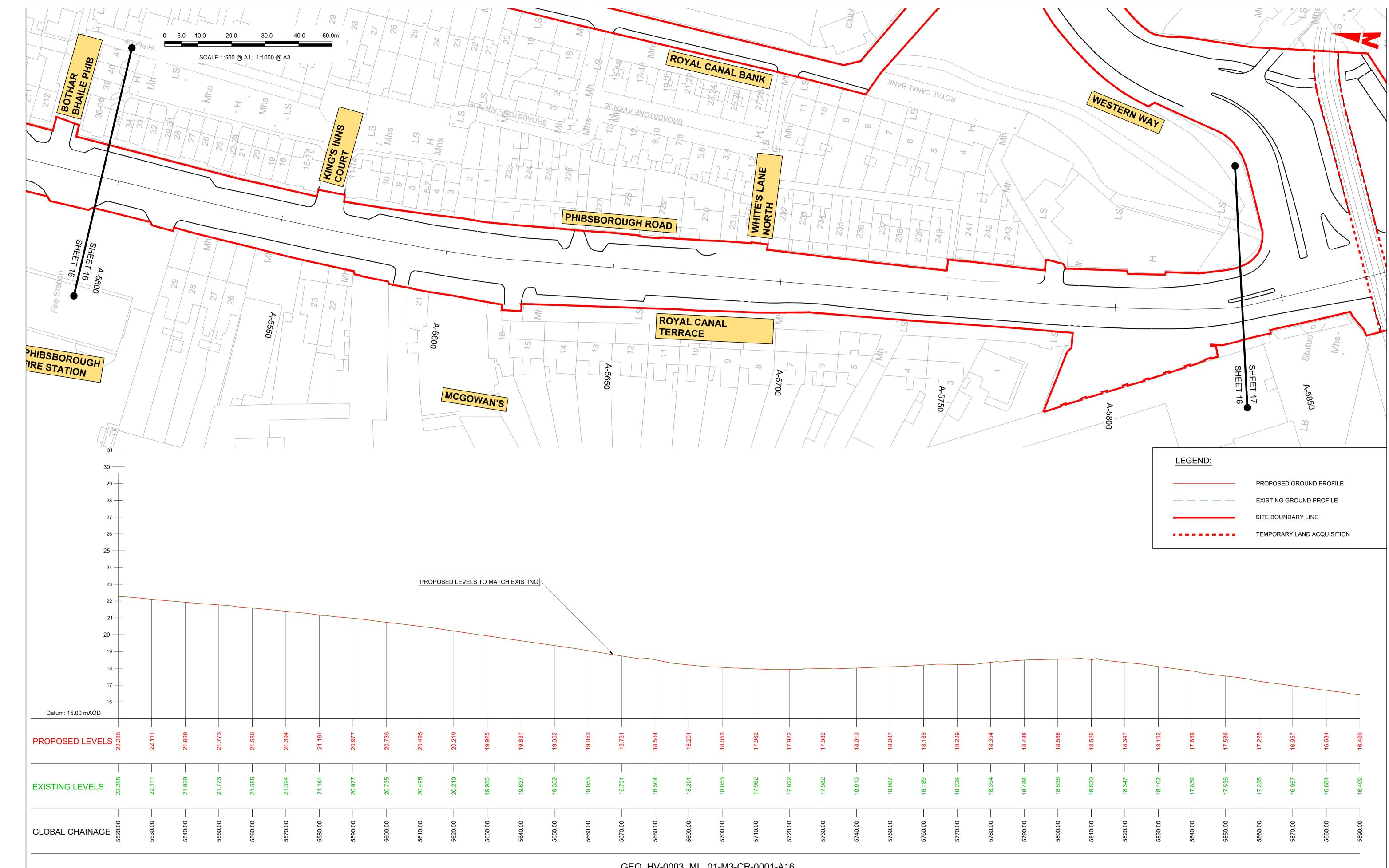
Transverse Mercator Grid (ITM) as defined by OSi active local e. The information contained herein has been provided by the

NTA but does not purport to be comprehensive or final. Recipients should not rely on the information. Neither the NTA nor any of its directors, officers, employees, agents, stakeholders or advisers make any representation or warranty as to, or accept any liability or responsibility in relation to, the adequacy, accuracy, reasonableness or completeness of the information provided as part of this document or any matter on which the information is based (including but not limited to loss or damage arising as a result of reliance by recipients on the information or any part of it). Any liabilities are hereby expressly disclaimed.



GEO_HV-0003_ML_01-M3-CR-0001-A15 SCALE: H 1:500, V 1:100

	Rev	Date	Drn	Chk'	d App'o	1	Description	Client			Engineering [Designer		Programme Title	BUSCONNECTS D	UBLIN	
	M01	13/05/202	2 NCI	EFC	SMG	ISSUE	FOR PHASE 4: PLANNING		NT/			DUL		CORE	BUS CORRIDORS INFRAS	TRUCTURE WORK	(S
~									Údarás Náisi National Trans	únta lompair		OUGHAN & O'DONO	VAN TYPSA	Drawing Title BALLYN	IUN / FINGLAS TO CITY CENTRE COF		1E
C								Date 13/0	05/2022	Scale 1:1000@A1 1:2000@A3		Checked EFD	Approved SMG		MAINLINE PLAN AND PF	ROFILE	
								Project C BC	Code C	Driginator Code ROT	QMS Code	•	·	Drawing File Name BCIDD-ROT-GEC	_HV-0304_ML_00-M2-CR-0001	Sheet Number Status 15 of 31 A	Rev M0



- Disclaimer a. © National Transport Authority (NTA) 2022. This drawing is confidential and the copyright in it is owned by NTA. This drawing must not be either loaned, copied or otherwise
- reproduced in whole or in part or used for any purpose without the prior permission of NTA.
- This drawing is to be used for the design element identified in the titlebox. Other information shown is to be considered indicative only. The drawing is to be read in conjunction with all other relevant design drawings.
- O.S. data used for plans are printed under © Ordnance Survey Ireland Government of Ireland. All rights reserved. Licence Number 2022/OSi_NMA_180 National Transport Authority. All elevations are in metres and relate to OSi Geoid Model (OSGM15) Malin Head. All Co-ordinates are in Irish
- GPS station. d. Information concerning the position of apparatus shown on this drawing is based on drawings supplied by the utility owners and/or the utility works contractor, whilst every care has been taken in the preparation of this drawing, positions should be taken as approximate and are intended for general guidance only and no representation is made by the NTA as to the accuracy, completeness, sufficiency or otherwise of this drawing and the position of the apparatus. The information contained herein does not purport to be comprehensive or final as the apparatus is subject to being altered and/or superceded. Recipients should not rely on this information. Any liabilities are hereby expressly disclaimed.

Transverse Mercator Grid (ITM) as defined by OSi active local e. The information contained herein has been provided by the

expressly disclaimed.

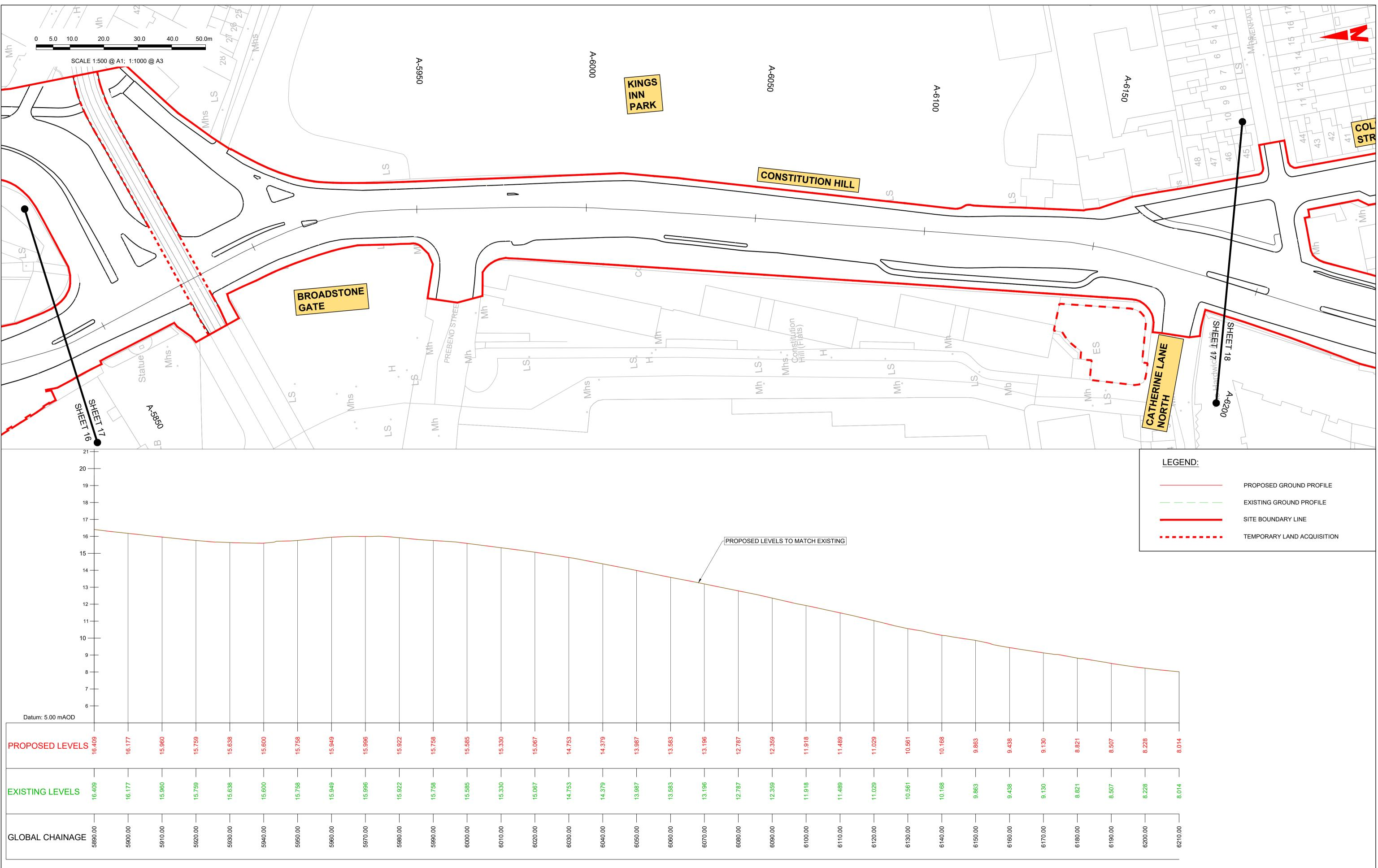
NTA but does not purport to be comprehensive or final. Recipients should not rely on the information. Neither the NTA nor any of its directors, officers, employees, agents, stakeholders or advisers make any representation or warranty as to, or accept any liability or responsibility in relation to, the adequacy, accuracy, reasonableness or completeness of the information provided as part of this document or any matter on which the information is based (including but not limited to loss or damage arising as a result of reliance by recipients on the information or any part of it). Any liabilities are hereby



ISTING																										
19.637	19.352	19.053	18.731	18.504	18.201	18.053	17.962	17.922	17.982	18.013	18.087	18.189	18.229	18.354	18.488	18.536	18.520	18.347	18.102	17.839	17.536	17.225	16.957	16.684	16.409	
19.637	19.352	19.053	18.731	18.504	18.201	18.053	17.962	17.922	17.982 —	18.013	18.087	18.189	18.229	18.354	18.488	18.536	18.520	18.347	18.102	17.839	17.536	17.225 —	16.957	16.684	16.409	
5640.00	5650.00	5660.00	5670.00	5680.00	5690.00	5700.00	5710.00	5720.00	5730.00 —	5740.00 —	5750.00 —	5760.00	5770.00	5780.00	5790.00	5800.00	5810.00	5820.00	5830.00	5840.00	5850.00	5860.00	5870.00	5880.00	5890.00	

GEO_HV-0003_ML_01-M3-CR-0001-A16 SCALE: H 1:500, V 1:100

	Rev	Date	Drn	Chk'	d App	'd	Description	Client			Engineering D	Designer		Programme Title BUSCONNECTS DUBLIN
	M01	13/05/2022	2 NCI	EFD) SM	G	ISSUE FOR PHASE 4: PLANNING		NT			ROD		CORE BUS CORRIDORS INFRASTRUCTURE WORKS
										siúnta lompair nsport Authority		OUGHAN & C'DONOV	AN TYPSA	Drawing Title BALLYMUN / FINGLAS TO CITY CENTRE CORE BUS CORRIDOR SCHEME
040 I's								Date 13/0	5/2022	Scale 1:1000@A1 1:2000@A3	Drawn NCI	Checked EFD	Approved SMG	MAINLINE PLAN AND PROFILE
								Project C B(ode CIDD	Originator Code ROT	QMS Code	•	·	Drawing File Name BCIDD-ROT-GEO_HV-0304_ML_00-M2-CR-0001 16 of 31 A M0



- Disclaimer a. © National Transport Authority (NTA) 2022. This drawing is confidential and the copyright in it is owned by NTA. This drawing must not be either loaned, copied or otherwise
- reproduced in whole or in part or used for any purpose without the prior permission of NTA.
- a) This drawing is to be used for the design element identified in the titlebox. Other information shown is to be considered indicative only. The drawing is to be read in conjunction with all other relevant design drawings.
- O.S. data used for plans are printed under © Ordnance Survey Ireland Government of Ireland. All rights reserved. Licence Number 2022/OSi_NMA_180 National Transport Authority. All elevations are in metres and relate to OSi Geoid Model (OSGM15) Malin Head. All Co-ordinates are in Irish
- GPS station. d. Information concerning the position of apparatus shown on this drawing is based on drawings supplied by the utility owners and/or the utility works contractor, whilst every care has been taken in the preparation of this drawing, positions should be taken as approximate and are intended for general guidance only and no representation is made by the NTA as to the accuracy, completeness, sufficiency or otherwise of this drawing and the position of the apparatus. The information contained herein does not purport to be comprehensive or final as the apparatus is subject to being altered and/or superceded. Recipients should not rely on this information. Any liabilities

Transverse Mercator Grid (ITM) as defined by OSi active local e. The information contained herein has been provided by the NTA but does not purport to be comprehensive or final. Recipients should not rely on the information. Neither the NTA nor any of its directors, officers, employees, agents, stakeholders or advisers make any representation or warranty

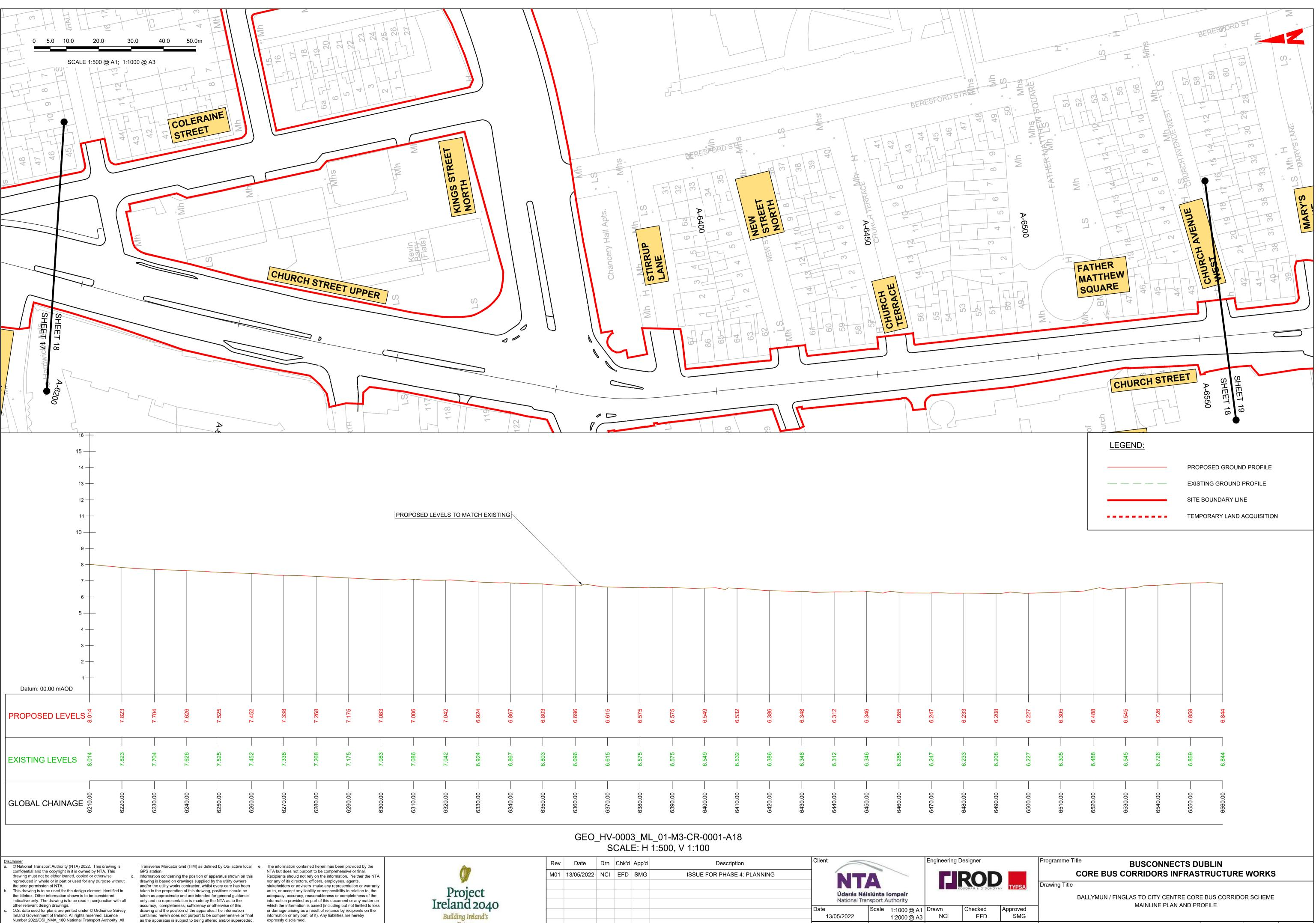
as to, or accept any liability or responsibility in relation to, the adequacy, accuracy, reasonableness or completeness of the information provided as part of this document or any matter on which the information is based (including but not limited to loss or damage arising as a result of reliance by recipients on the information or any part of it). Any liabilities are hereby expressly disclaimed.



							PROPOSE	ED LEVELS T	O MATCH E	XISTING						
00000	15.067	14.753	14.379	13.987	13.583	13.196	12.787	12.359	11.918	11.489	11.029	10.561	10.168	9.863	9.438	9.130
0000	15.067	14.753	14.379	13.987	13.583	13.196	12.787	12.359	11.918	11.489	11.029	10.561	10.168	00	.00	6170.00
	6020.00	6030.00	6040.00	6050.00	6060.00	6070.00	6080.00	00.0609	6100.00	6110.00	6120.00	6130.00	6140.00	6150.00	6160.00	

GEO_HV-0003_ML_01-M3-CR-0001-A17 SCALE: H 1:500, V 1:100

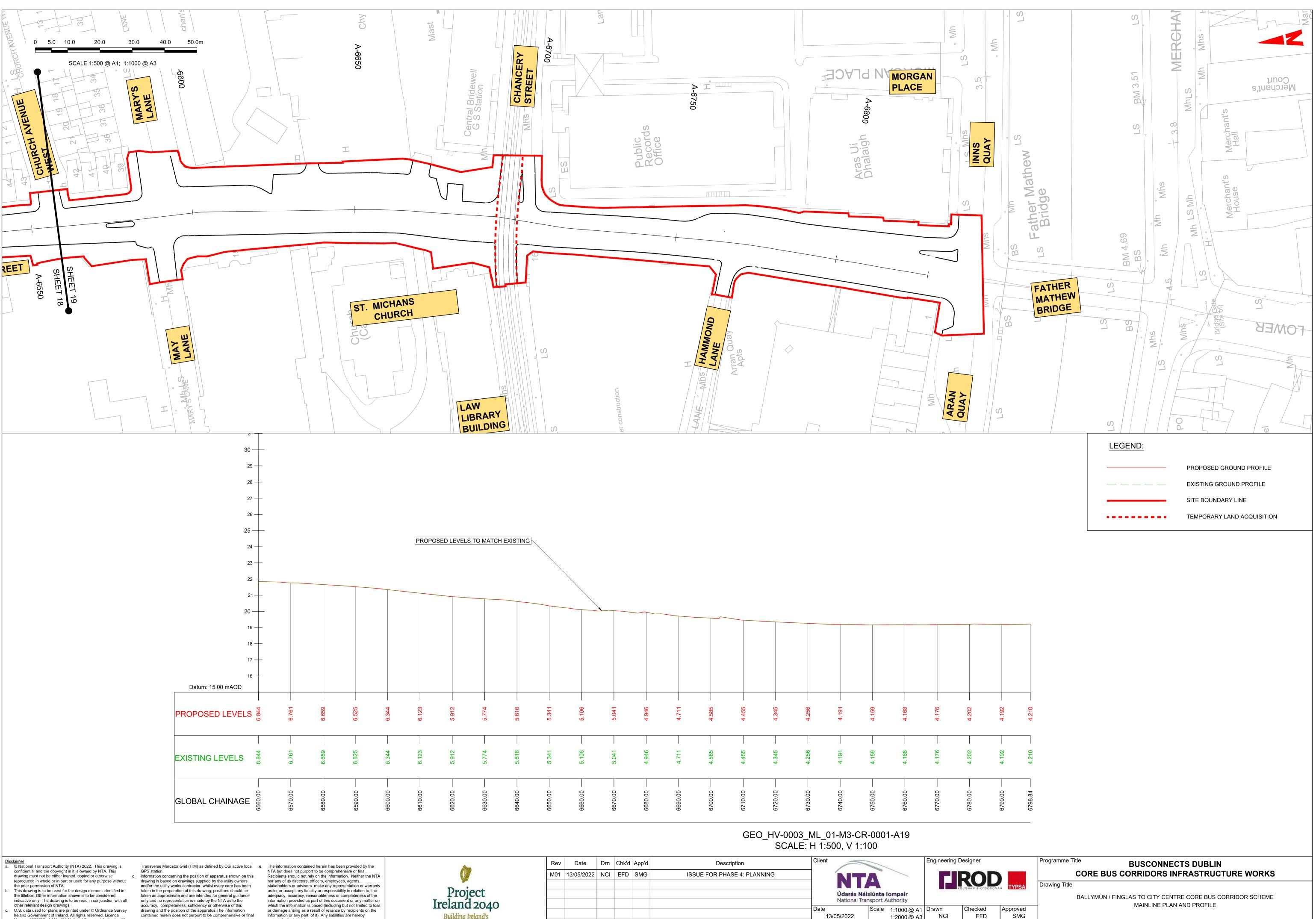
	00ALL. 11 1.000	, • 1.100								
	Rev Date Drn Chk'd App'd	Description	Client		Engineering [Designer		Programme Title BUSCONNECTS D	UBLIN	
	M01 13/05/2022 NCI EFD SMG	ISSUE FOR PHASE 4: PLANNING				DUD		CORE BUS CORRIDORS INFRAS	STRUCTURE WORKS	
ct				A		OUGHAN & C'DONOV	TYPSA	Drawing Title		
ct				isiúnta lompair Insport Authority				BALLYMUN / FINGLAS TO CITY CENTRE COP MAINLINE PLAN AND P		
2040			Date 13/05/2022	Scale 1:1000@A1	1	Checked EFD	Approved SMG	- MAINLINE PLAN AND P	ROFILE	
and's			Project Code	1:2000 @ A3 Originator Code	QMS Code		SIVIG	Drawing File Name	Sheet Number Status	Rev
			BCIDD	ROT				BCIDD-ROT-GEO_HV-0304_ML_00-M2-CR-0001		M01



- Ireland Government of Ireland. All rights reserved. Licence Number 2022/OSi_NMA_180 National Transport Authority. All elevations are in metres and relate to OSi Geoid Model (OSGM15) Malin Head. All Co-ordinates are in Irish
- as the apparatus is subject to being altered and/or superceded. Recipients should not rely on this information. Any liabilities



			-	•••							
	Rev	Date	Drn	Chk'd	App'd	Description	Client			Engineering D	esigner
	M01	13/05/2022	NCI	EFD	SMG	ISSUE FOR PHASE 4: PLANNING	ŃT		<u> </u>		ROD
ct							Údarás N a National Tr				UGHAN & C'DONOVA
2040 md's							Date 13/05/2022	Scale	1:1000@A1 1:2000@A3		Checked EFD
							Project Code BCIDD	Origina	tor Code ROT	QMS Code	•



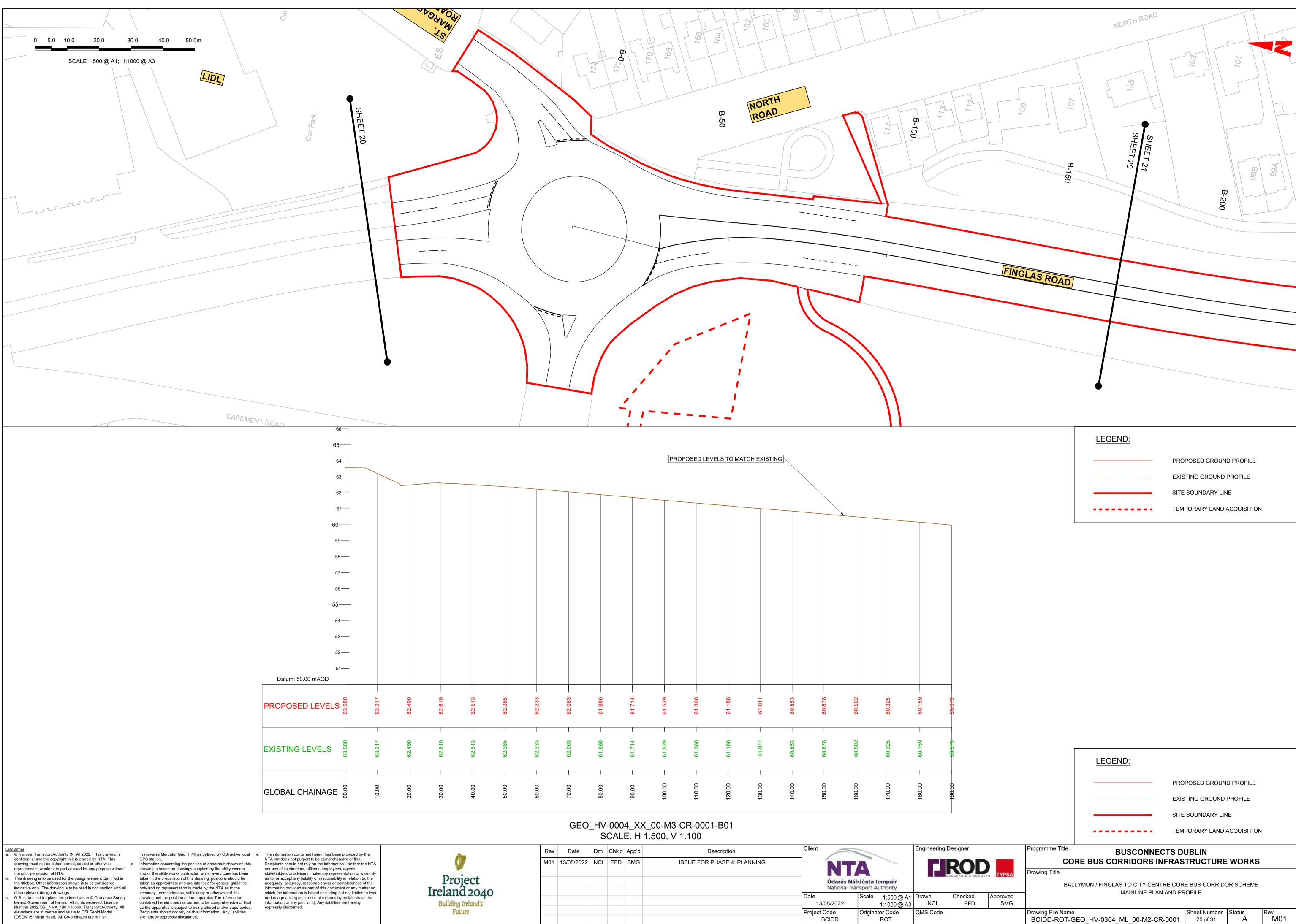
- Ireland Government of Ireland. All rights reserved. Licence Number 2022/OSi_NMA_180 National Transport Authority. All elevations are in metres and relate to OSi Geoid Model (OSGM15) Malin Head. All Co-ordinates are in Irish
- contained herein does not purport to be comprehensive or final as the apparatus is subject to being altered and/or superceded. Recipients should not rely on this information. Any liabilities

information or any part of it). Any liabilities are hereby expressly disclaimed.



	Rev	Date	Drn	Chk'd	App'd	Description	Client				Engineering D	esigner
	M01	13/05/2022	NCI	EFD	SMG	ISSUE FOR PHASE 4: PLANNING		NT				SUD
ct								Údarás Náis National Tran			RO	UGHAN & O'DONOVA
2040 and's							Date 13/0	05/2022	Scale	1:1000@A1 1:2000@A3		Checked EFD
							Project C B(ode CIDD	Origina	tor Code ROT	QMS Code	

Α



elevations are in metres and relate to OSi Geoid Model (OSGM15) Malin Head. All Co-ordinates are in Irish

Recipients should not rely on this information. Any liabilities are hereby expressly disclaimed.



2	35	33	03	86	4	29	00	88	\	33	78	02	25	20	62
2 V	62.385	62.233	62.063	61.886	61.714	61.529	61.360	61.188	61.011	60.853	60.678	60.502	60.325	60.159	59.979
Ď	Ö	Ö	Ö	Q	Q	9	9	Q	Q	Ō	Ō	Ō	Ō	Ō	Û.
		I							I				I		
2	35	8	ŝ	80	4	50	80	8	Ξ	33	78	2	25	00	8
2 J	62.385	62.233	62.063	61.886	61.714	61.529	61.360	61.188	61.011	60.853	60.678	60.502	60.325	60.159	59.979
5	0	6	Ö	Ó	Ó	Ö	<u> </u>	Ó	Q	0	õ	Ö	õ	0	ŭ
													I		
ξ	0	0	8	0	8	00	00	8	8	00	00	8	00	8	8
	50.00	60.00	70.00	80.00	00.00	100.00	110.00	120.00	130.00	140.00	150.00	160.00	170.00	180.00	190.00
•				~		~	~	、	、	~	~	、	~	、	+

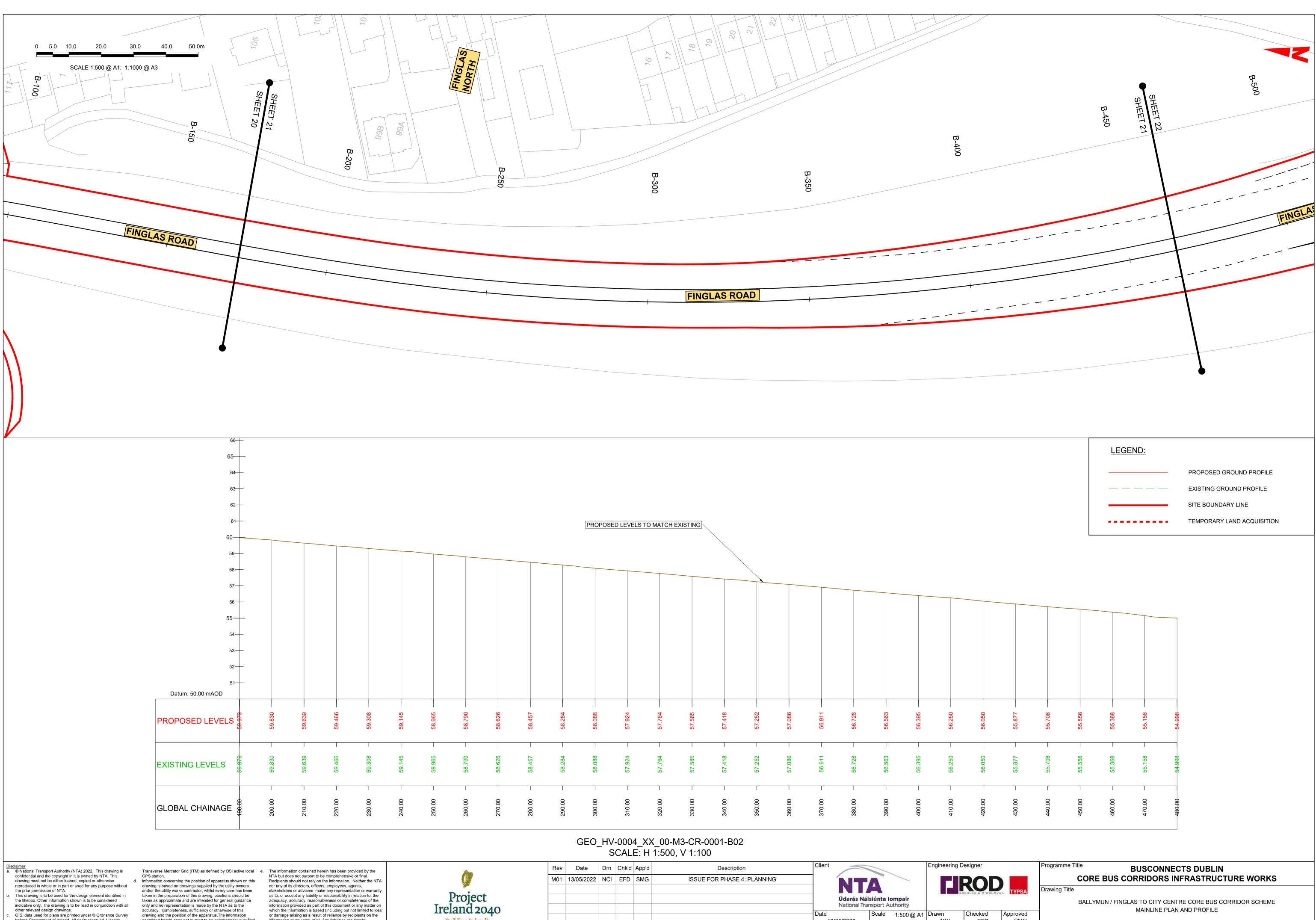
	Rev	Date	Drn	Chk'd	App'd	Description	Client			Engineering D	esigner
ct	M01	13/05/2022	NCI	EFD	SMG	ISSUE FOR PHASE 4: PLANNING		TA is Náisiúnt nal Transpor			
2040 Ind's							Date 13/05/2022	Scal	e 1:500@A1 1:1000@A3		Checked EFD
							Project Code BCIDD	Origi	nator Code ROT	QMS Code	

601	SHEET SHEET	
FINGLAS ROAD		B-200
	LEGEND:	
		SED GROUND PROFILE

EXISTING GROUND PROFILE

20 of 31

Α



- O.S. data used for plans are printed under © Ordnance Survey Ireland Government of Ireland. All rights reserved. Licence Number 2022/OSi_NMA_180 National Transport Authority. All elevations are in metres and relate to OSi Geoid Model (OSGM15) Malin Head. All Co-ordinates are in Irish
- accuracy, completeness, sufficiency or otherwise of this drawing and the position of the apparatus. The information contained herein does not purport to be comprehensive or final as the apparatus is subject to being altered and/or superceded. Recipients should not rely on this information. Any liabilities are hereby expressly disclaimed.

which the information is based (including but not limited to loss or damage arising as a result of reliance by recipients on the information or any part of it). Any liabilities are hereby expressly disclaimed.

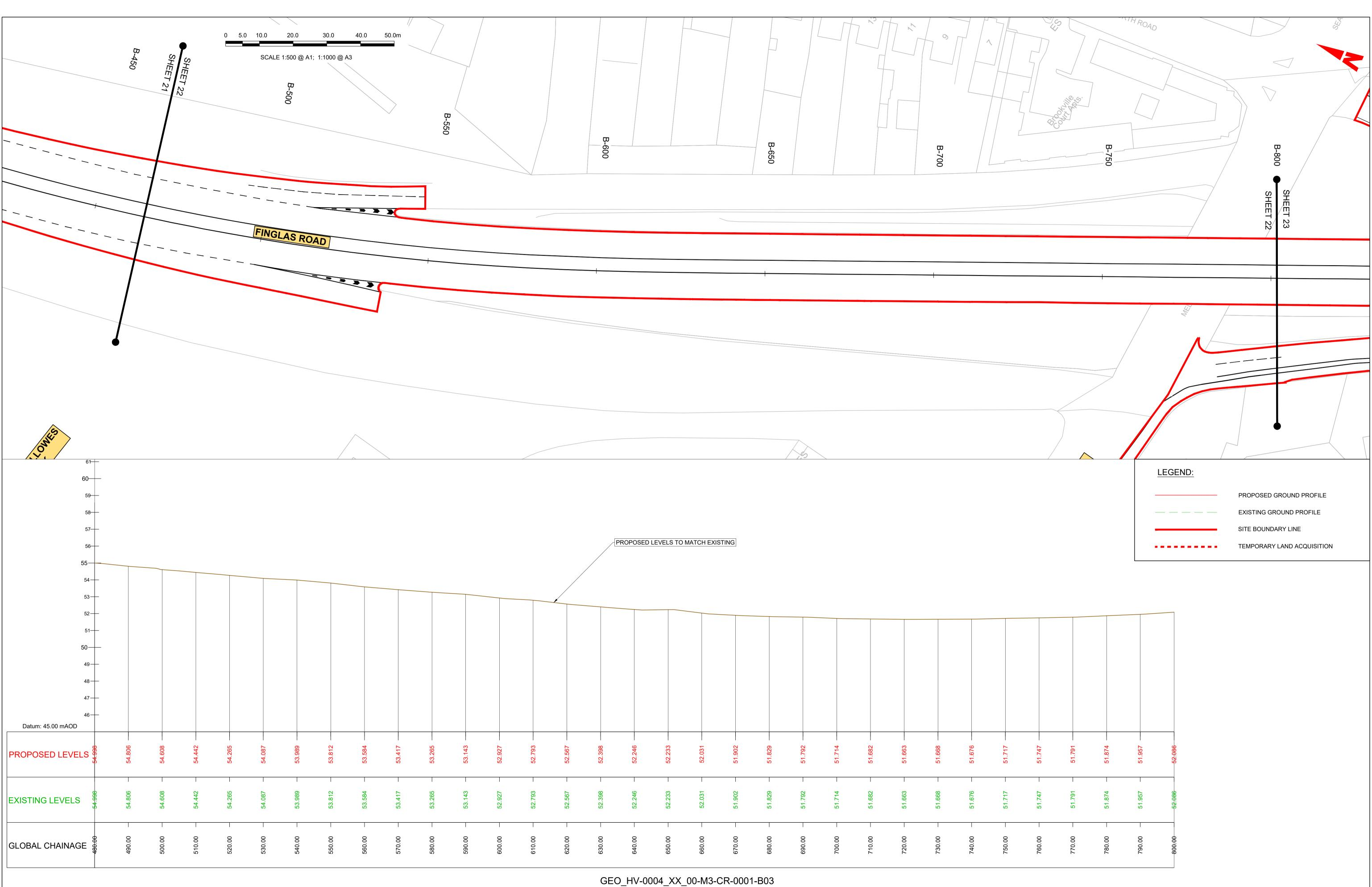


			PROPOS	ED LEVELS	TO MATCH I										
58.626 -	58.457 -	58.284 -	58.088	57.924 -	57.764 -	57.585 -	57.418 -	57.252 -	57.086 -	56.911 -	56.728 -	56.563 -	56.395 -	56.250 -	56.050 -
58.626	58.457	58.284	58.088	57.924	57.764 —	57.585	57.418	57.252	57.086	56.911	56.728	56.563	56.395	56.250	56.050
270.00	280.00	290.00	300.00	310.00	320.00	330.00	340.00	350.00	360.00	370.00	380.00	390.00	400.00	410.00	420.00

			-	····								
	Rev	Date	Drn	Chk'd	App'd	Description	Client				Engineering D	esigner
ct	M01	13/05/2022	NCI	EFD	SMG	ISSUE FOR PHASE 4: PLANNING		Údarás Náis National Trar			RO	
2040 and's							Date 13/	05/2022	Scale	1:500 @ A1 1:1000 @ A3	Drawn NCI	Checked EFD
							Project (E	Code SCIDD	Origina	tor Code ROT	QMS Code	

SMG

Sheet Number Status Drawing File Name Rev BCIDD-ROT-GEO_HV-0304_ML_00-M2-CR-0001 M01 21 of 31 Α



- Disclaimer a. © National Transport Authority (NTA) 2022. This drawing is confidential and the copyright in it is owned by NTA. This drawing must not be either loaned, copied or otherwise
- reproduced in whole or in part or used for any purpose without the prior permission of NTA.
- This drawing is to be used for the design element identified in the titlebox. Other information shown is to be considered indicative only. The drawing is to be read in conjunction with all other relevant design drawings.
- O.S. data used for plans are printed under © Ordnance Survey Ireland Government of Ireland. All rights reserved. Licence Number 2022/OSi_NMA_180 National Transport Authority. All elevations are in metres and relate to OSi Geoid Model (OSGM15) Malin Head. All Co-ordinates are in Irish
- GPS station. d. Information concerning the position of apparatus shown on this drawing is based on drawings supplied by the utility owners and/or the utility works contractor, whilst every care has been taken in the preparation of this drawing, positions should be taken as approximate and are intended for general guidance only and no representation is made by the NTA as to the accuracy, completeness, sufficiency or otherwise of this drawing and the position of the apparatus. The information contained herein does not purport to be comprehensive or final as the apparatus is subject to being altered and/or superceded. Recipients should not rely on this information. Any liabilities are hereby expressly disclaimed.

Transverse Mercator Grid (ITM) as defined by OSi active local e. The information contained herein has been provided by the

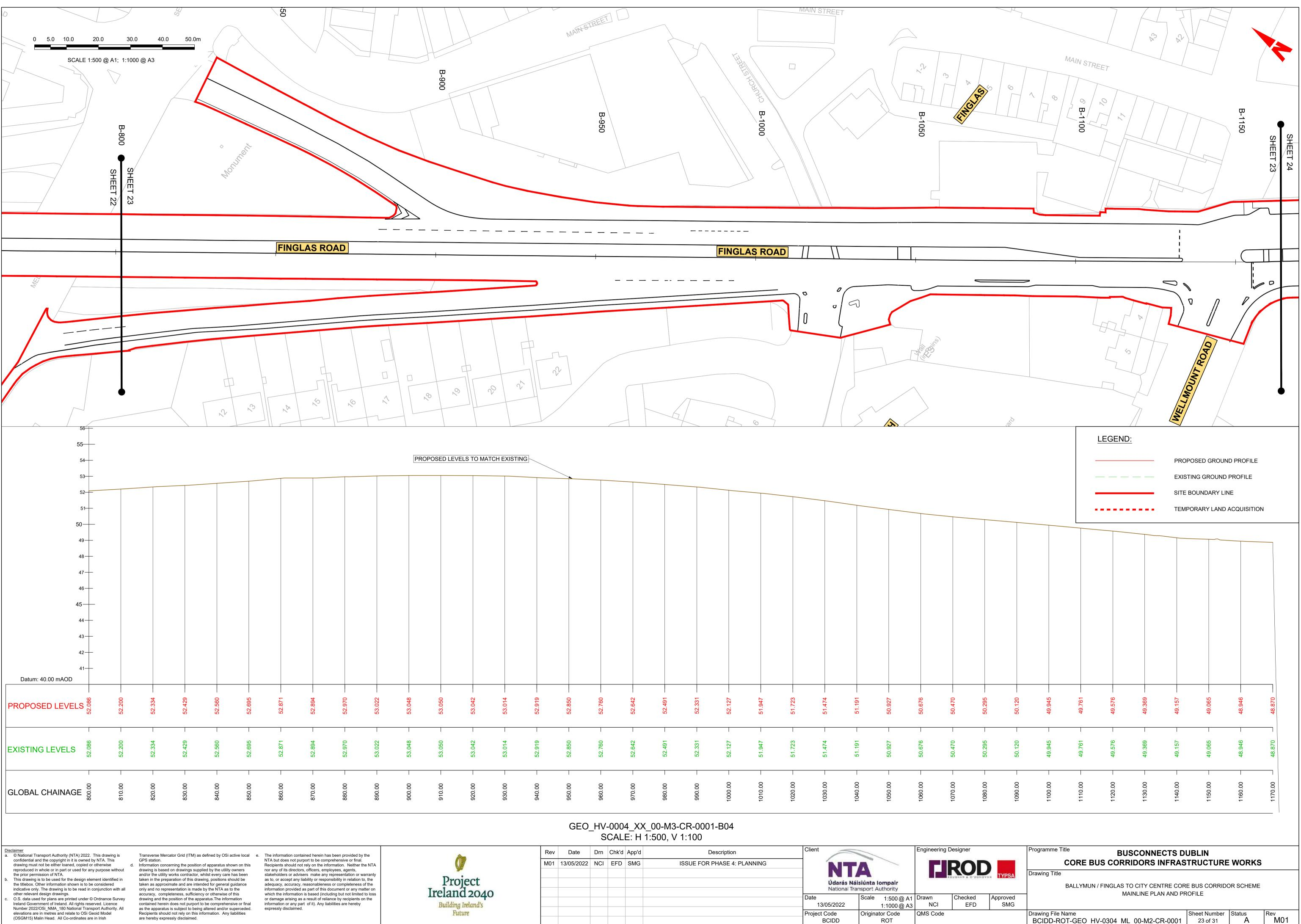
expressly disclaimed.

NTA but does not purport to be comprehensive or final. Recipients should not rely on the information. Neither the NTA nor any of its directors, officers, employees, agents, stakeholders or advisers make any representation or warranty as to, or accept any liability or responsibility in relation to, the adequacy, accuracy, reasonableness or completeness of the information provided as part of this document or any matter on which the information is based (including but not limited to loss or damage arising as a result of reliance by recipients on the information or any part of it). Any liabilities are hereby



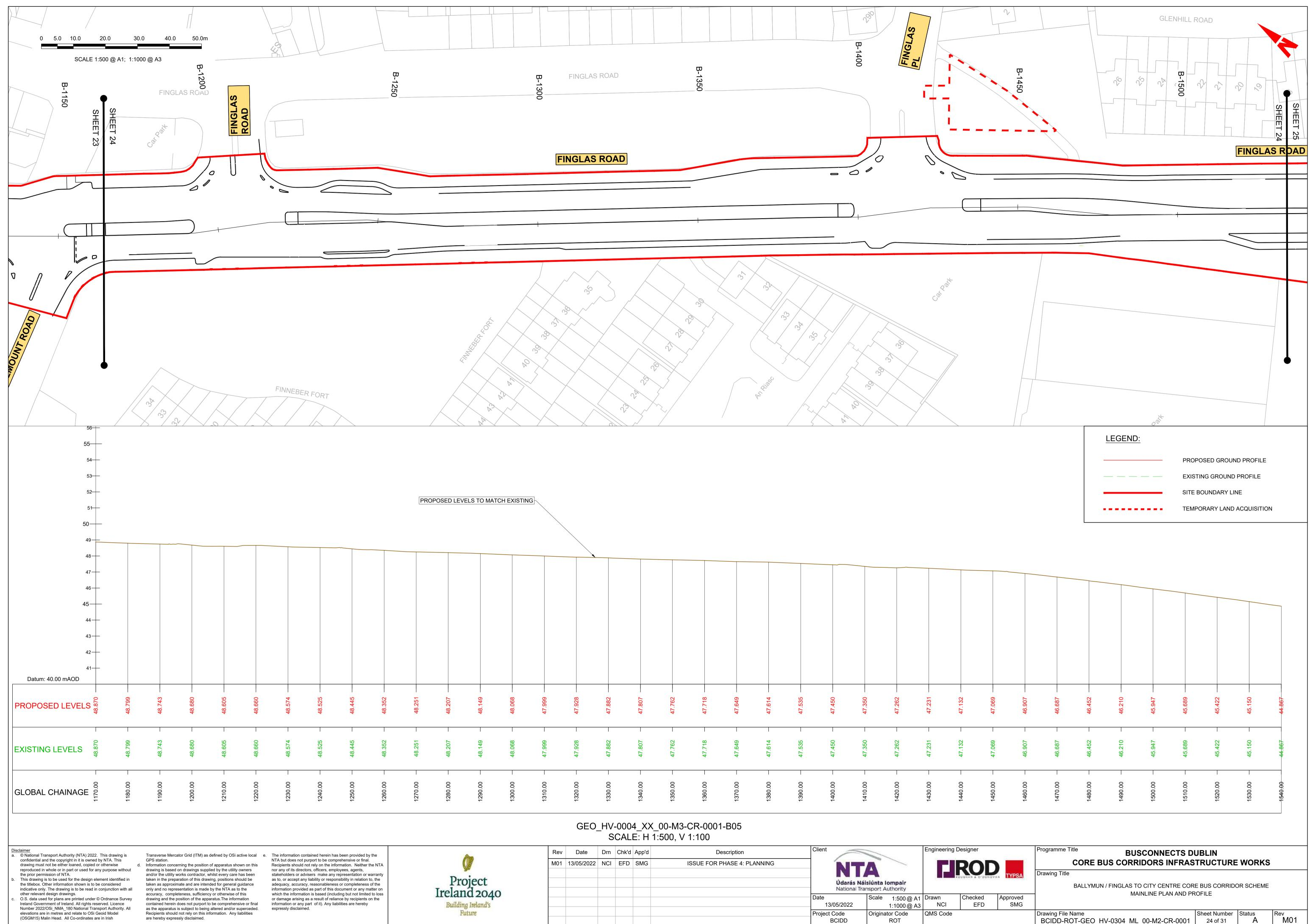
SCALE: H 1:500, V 1:100

	Rev Da	ate	Drn	Chk'd	App'd	Description	Client			Engineering I	Designer		Programme Title BUSCONNECTS DUBLIN	
	M01 13/05/	/2022	NCI	EFD	SMG	ISSUE FOR PHASE 4: PLAN	NG	NT			ROL		CORE BUS CORRIDORS INFRASTRUCTURE WOR	KS
t								Údarás Nái:	siúnta lompair nsport Authority		OUGHAN & C'DONOV	VAN TYPSA	Drawing Title BALLYMUN / FINGLAS TO CITY CENTRE CORE BUS CORRIDOR SCH	EME
040 nd's							Date 13	3/05/2022	Scale 1:500@A1 1:1000@A3		Checked EFD	Approved SMG	MAINLINE PLAN AND PROFILE	
							Project	t Code BCIDD	Originator Code ROT	QMS Code	·	·	Drawing File Name Sheet Number Status BCIDD-ROT-GEO_HV-0304_ML_00-M2-CR-0001 22 of 31 A	Rev M01





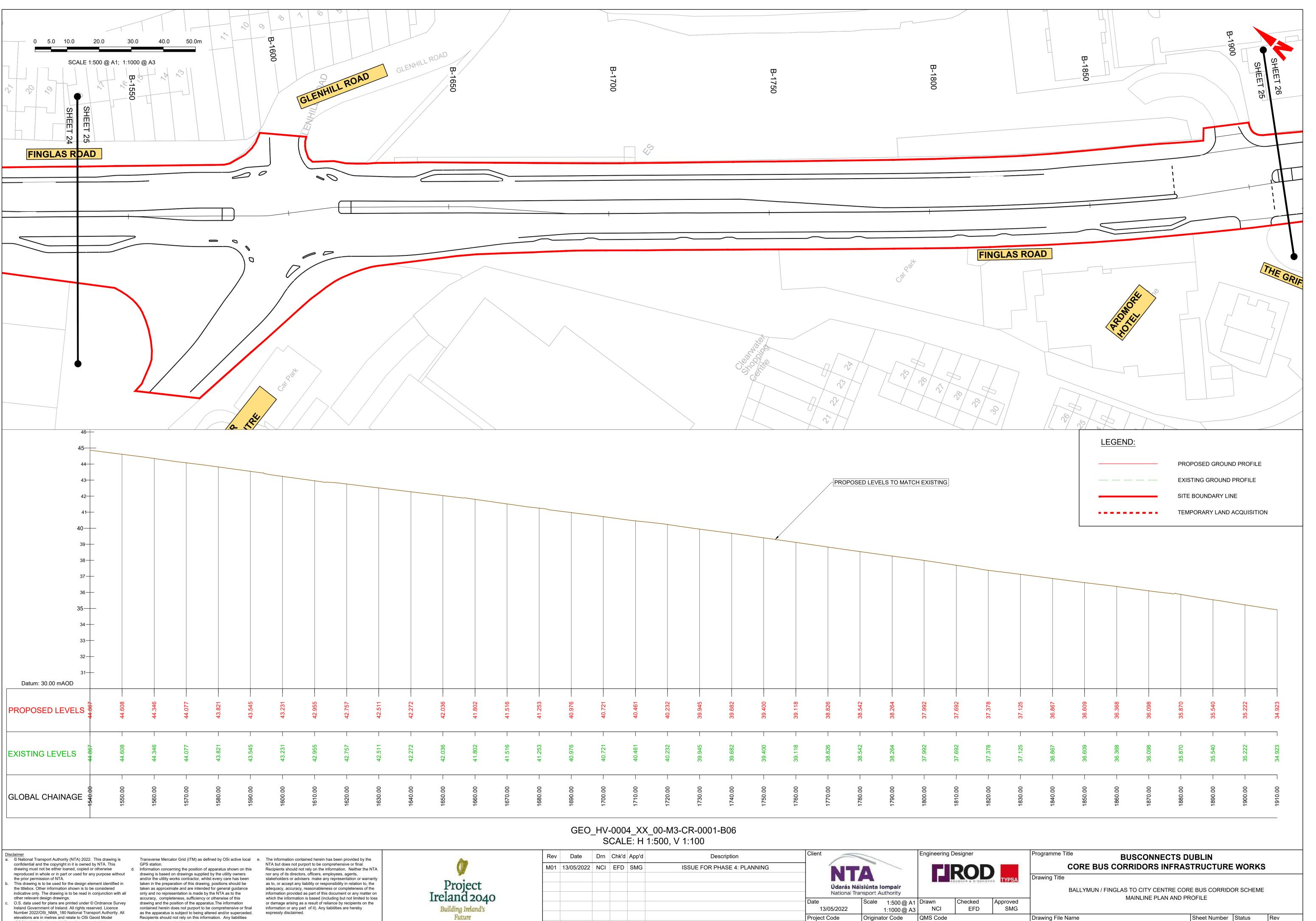
	Rev	Date	Drn	Chk'd	App'd	Description	Client			Engineering D	esigner
	M01	13/05/2022	NCI	EFD	SMG	ISSUE FOR PHASE 4: PLANNING	N		9		ROD
ct								Náisiúnta Iompair Transport Authority			UGHAN & O DONOVA
2040 Ind's							Date 13/05/2022	Scale 1:500 1:1000		Drawn NCI	Checked EFD
							Project Code BCIDD	Originator Cod ROT	e	QMS Code	





	Rev	Date	Drn	Chk'd	App'd	Description	Client			Engineering D	esigner
ct	M01	13/05/2022	NCI	EFD	SMG	ISSUE FOR PHASE 4: PLANNING		ATA Arás Náisiúnta Itional Transport A			
2040 Ind's							Date 13/05/2	Scale	1:500@A1 1:1000@A3		Checked EFD
							Project Code BCID	, end	ator Code ROT	QMS Code	

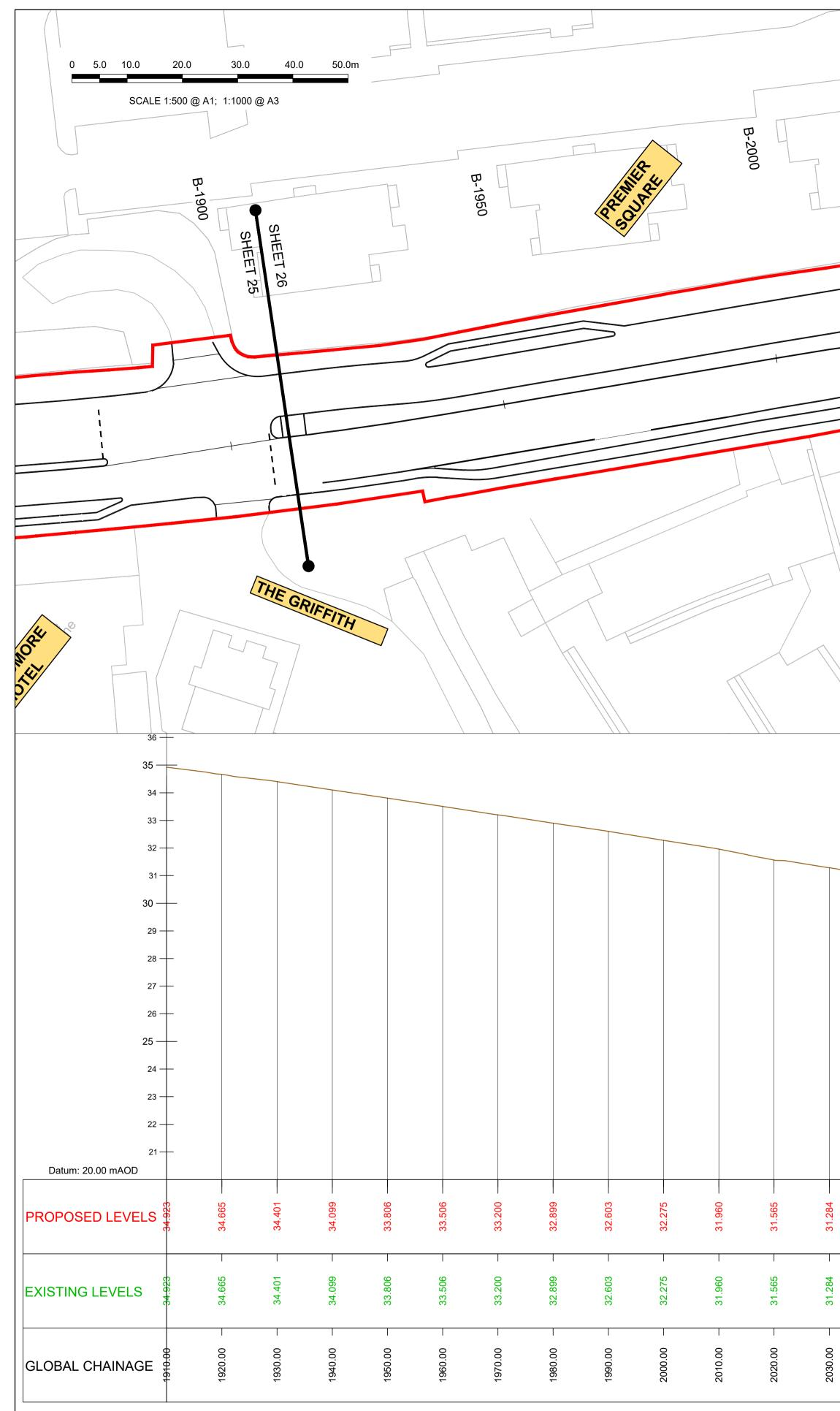
DO NOT SCALE USE FIGURED DIMENSIONS ONLY



- elevations are in metres and relate to OSi Geoid Model (OSGM15) Malin Head. All Co-ordinates are in Irish



	Rev	Date	Drn	Chk'd	App'd	Description	Client			Engineering D	esigner
	M01	13/05/2022	NCI	EFD	SMG	ISSUE FOR PHASE 4: PLANNING		ATL			ROD
ct								larás Náisiúnta Itional Transport A		NO NO	UGHAN & O'DONOVA
2040 Ind's							Date 13/05/2	2022 Scale	1:500@A1 1:1000@A3	Drawn NCI	Checked EFD
							Project Code BCID	-	tor Code ROT	QMS Code	



- Disclaimer a. © National Transport Authority (NTA) 2022. This drawing is confidential and the copyright in it is owned by NTA. This drawing must not be either loaned, copied or otherwise
- reproduced in whole or in part or used for any purpose without the prior permission of NTA.
- This drawing is to be used for the design element identified in the titlebox. Other information shown is to be considered indicative only. The drawing is to be read in conjunction with all other relevant design drawings.
- O.S. data used for plans are printed under © Ordnance Survey Ireland Government of Ireland. All rights reserved. Licence Number 2022/OSi_NMA_180 National Transport Authority. All elevations are in metres and relate to OSi Geoid Model (OSGM15) Malin Head. All Co-ordinates are in Irish
- GPS station. d. Information concerning the position of apparatus shown on this drawing is based on drawings supplied by the utility owners and/or the utility works contractor, whilst every care has been taken in the preparation of this drawing, positions should be taken as approximate and are intended for general guidance only and no representation is made by the NTA as to the accuracy, completeness, sufficiency or otherwise of this drawing and the position of the apparatus. The information contained herein does not purport to be comprehensive or final as the apparatus is subject to being altered and/or superceded. Recipients should not rely on this information. Any liabilities are hereby expressly disclaimed.

Transverse Mercator Grid (ITM) as defined by OSi active local e. The information contained herein has been provided by the NTA but does not purport to be comprehensive or final. Recipients should not rely on the information. Neither the NTA nor any of its directors, officers, employees, agents, stakeholders or advisers make any representation or warranty as to, or accept any liability or responsibility in relation to, the adequacy, accuracy, reasonableness or completeness of the information provided as part of this document or any matter on which the information is based (including but not limited to loss or damage arising as a result of reliance by recipients on the

information or any part of it). Any liabilities are hereby

expressly disclaimed.



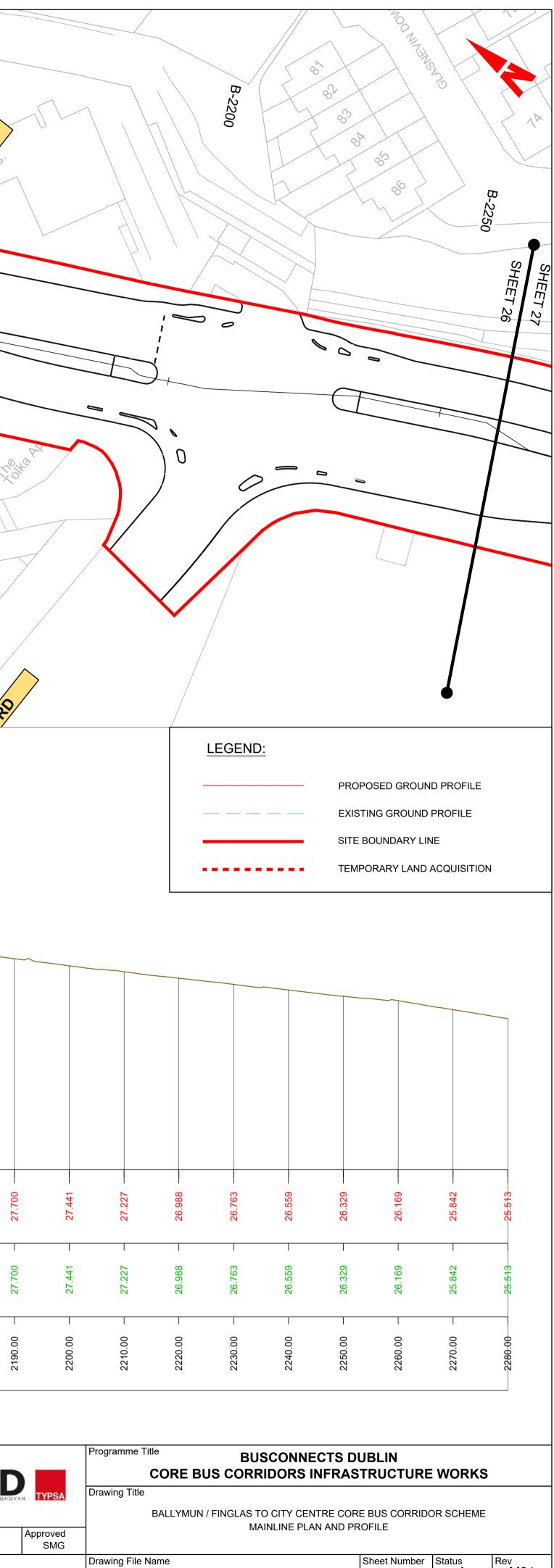
B-2050 Drenie Solve	
The Lean Massing Strain	
Received and the second	JQD/

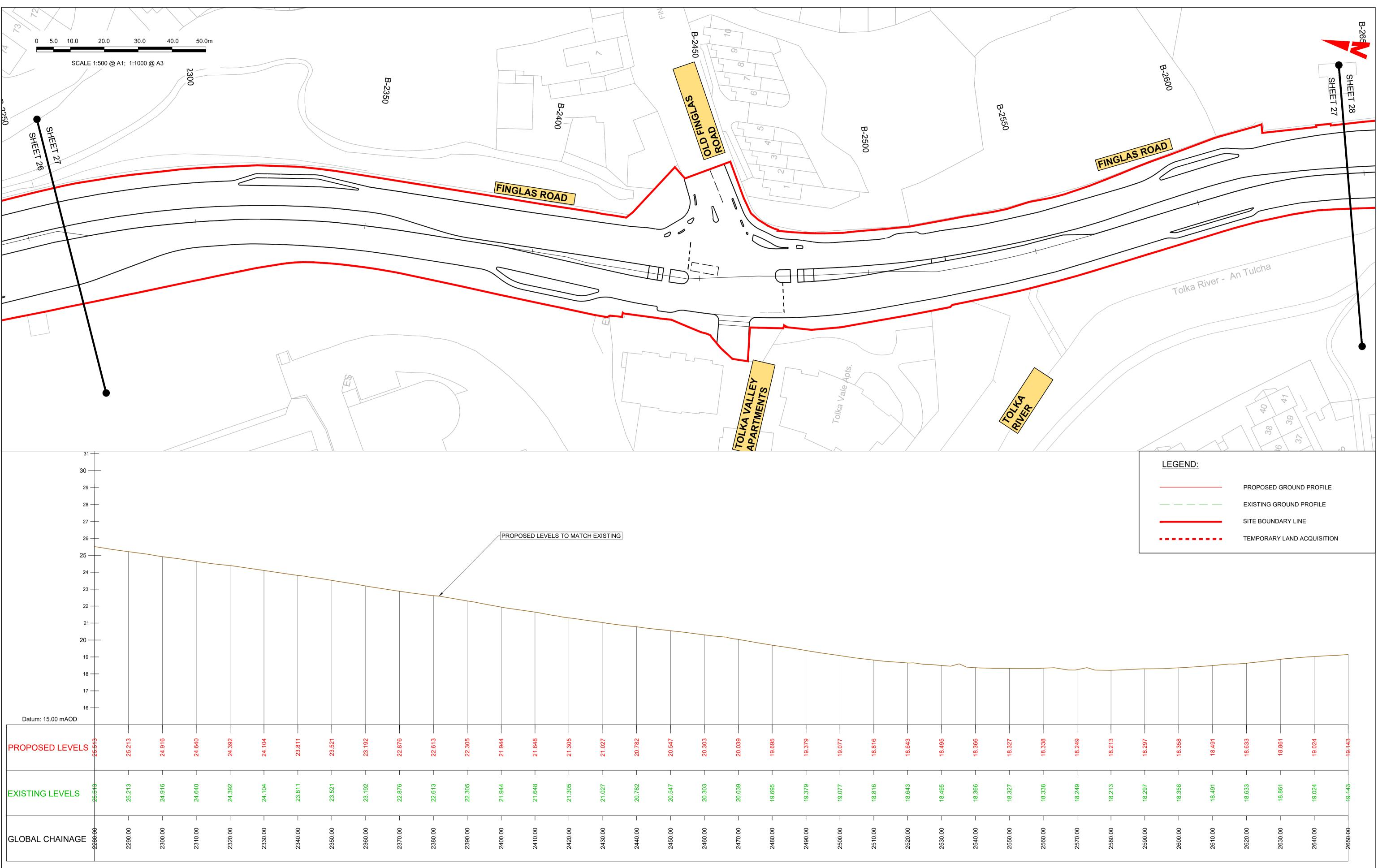
PROPOSED LEVELS TO MATCH EXIS	
APROPOSED LEVELS TO MATCH EXIS	STING
	_

I			I						I	I					I	
31.284	30.928	30.614	30.332	30.075	29.807	29.579	29.385	29.184	29.020	28.870	28.721	28.547	28.342	28.153	27.945	27.700
<u>с.</u>	30.	30.	30.	30.	29.	29.	29.	29.	29.	28.	28.	28.	28.	28.	27.	27.
I															<u> </u>	
4	œ	4	N	Q	~	o	2	4	0	0	<u>~</u>	~	N	e	2	0
31.284	30.928	30.614	30.332	30.075	29.807	29.579	29.385	29.184	29.020	28.870	28.721	28.547	28.342	28.153	27.945	27.700
ν.	30	30	30	30	50	50	50	56	50	58	5	58	58	28	27	27
<u>B</u> .	00	00	00.	00.	00.	00.	00.	00.	00.	00.	00.	00.	00.	00.	00.	00
2030.00	2040.00	2050.00	2060.00	2070.00	2080.00	2090.00	2100.00	2110.00	2120.00	2130.00	2140.00	2150.00	2160.00	2170.00	2180.00	2190.00
N	5	5	2(5	5	5	Ň	Ń	Ń	, S	Ň	Ň	Ń	, S	Ň	Ń.

GEO_HV-0004_XX_00-M3-CR-0001-B07 SCALE: H 1:500, V 1:100

	Rev	Date	Drn	Chk'd	App'd	Description	Client		Engineering D	Designer	
ct	M01	13/05/2022	NCI	EFD	SMG	ISSUE FOR PHASE 4: PLANNING		isiúnta lompair Insport Authority			
040 Ind's							Date 13/05/2022	Scale 1:500@A1 1:1000@A3	Drawn NCI	Checked EFD	Appro S
							Project Code BCIDD	Originator Code ROT	QMS Code	•	
							DO NO	T SCALE USE FIGI	JRED DIME	NSIONS ON	ILY





- Disclaimer

 a.
 © National Transport Authority (NTA) 2022. This drawing is confidential and the copyright in it is owned by NTA. This
 drawing must not be either loaned, copied or otherwise
- reproduced in whole or in part or used for any purpose without the prior permission of NTA.
- This drawing is to be used for the design element identified in the titlebox. Other information shown is to be considered indicative only. The drawing is to be read in conjunction with all other relevant design drawings.
- O.S. data used for plans are printed under © Ordnance Survey Ireland Government of Ireland. All rights reserved. Licence Number 2022/OSi_NMA_180 National Transport Authority. All elevations are in metres and relate to OSi Geoid Model (OSGM15) Malin Head. All Co-ordinates are in Irish
- GPS station. d. Information concerning the position of apparatus shown on this drawing is based on drawings supplied by the utility owners and/or the utility works contractor, whilst every care has been taken in the preparation of this drawing, positions should be taken as approximate and are intended for general guidance only and no representation is made by the NTA as to the accuracy, completeness, sufficiency or otherwise of this drawing and the position of the apparatus. The information contained herein does not purport to be comprehensive or final as the apparatus is subject to being altered and/or superceded. Recipients should not rely on this information. Any liabilities

Transverse Mercator Grid (ITM) as defined by OSi active local e. The information contained herein has been provided by the NTA but does not purport to be comprehensive or final. Recipients should not rely on the information. Neither the NTA nor any of its directors, officers, employees, agents, stakeholders or advisers make any representation or warranty as to, or accept any liability or responsibility in relation to, the adequacy, accuracy, reasonableness or completeness of the information provided as part of this document or any matter on which the information is based (including but not limited to loss

or damage arising as a result of reliance by recipients on the

information or any part of it). Any liabilities are hereby

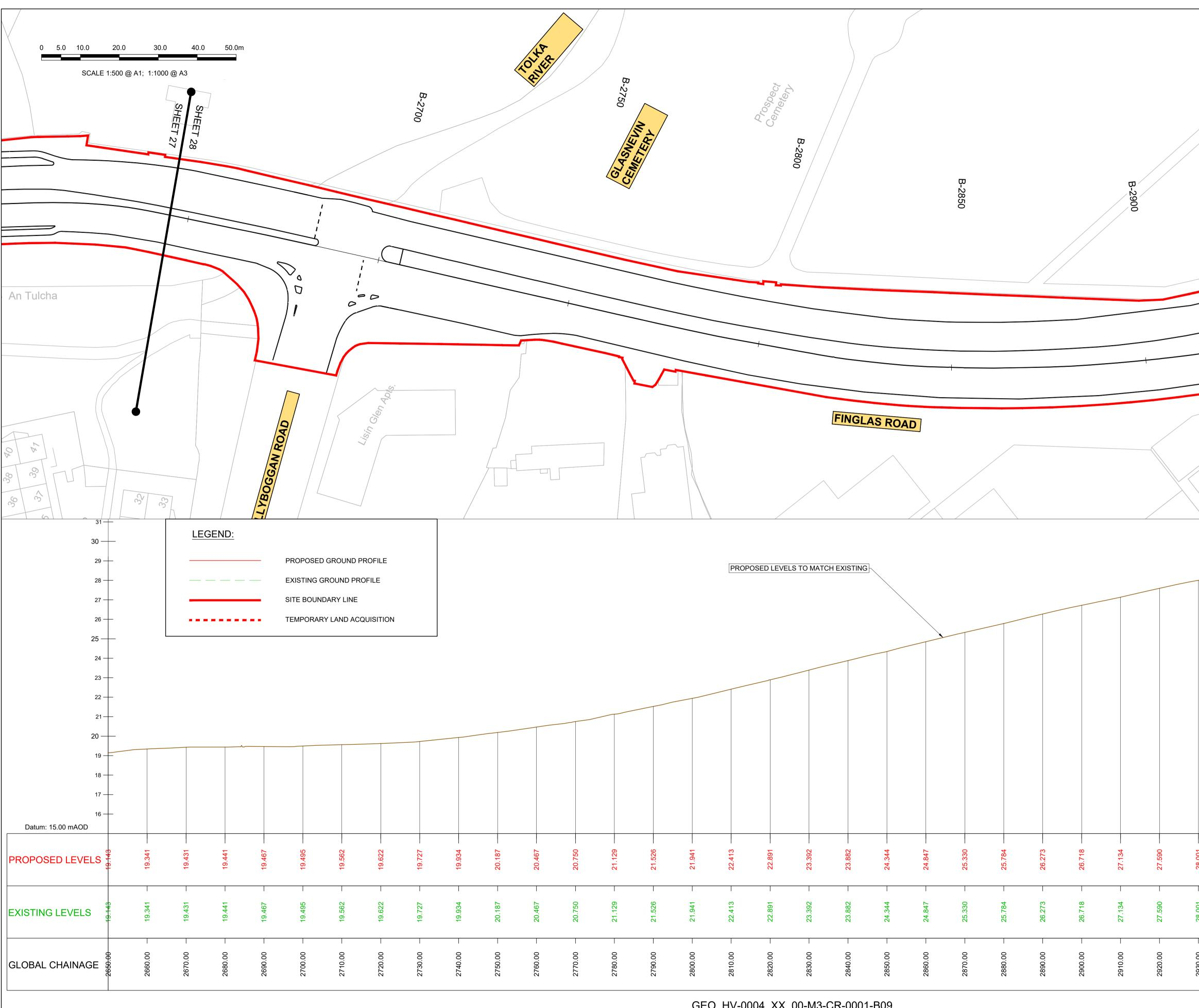
expressly disclaimed.



21.944 —	21.648 -	21.305 -	21.027 -	20.782	20.547	20.303 -	20.039 -	19.695	19.379 —	19.077	18.816 –	18.643	18.495 –	18.366	18.327	18.338 -	18.249 —	18.213 —	18.297	18.358	18.491 —	18.633 -	18.861 -	19.024 —	
21.944 —	21.648 —	21.305 —	21.027 —	20.782 —	20.547 —	20.303	20.039 —	19.695	19.379 —	19.077 —	18.816 —	18.643 —	18.495 —	18.366 —	18.327 —	18.338	18.249 —	18.213 —	- 18.297	18.358 —	18.491 —	18.633	18.861 —	19.024 —	
2400.00	2410.00 —	2420.00	2430.00 —	2440.00	2450.00	2460.00 —	2470.00	2480.00	2490.00	2500.00 —	2510.00	2520.00	2530.00	2540.00 —	2550.00 —	2560.00	2570.00	2580.00	2590.00	2600.00	2610.00	2620.00	2630.00	2640.00	

GEO_HV-0004_XX_00-M3-CR-0001-B08 SCALE: H 1:500, V 1:100

	Rev M01	Date 13/05/2022	 Chk'd A		Description R PHASE 4: PLANNING	Client	NT		Engineering D	esigner ROD		Programme Title CORE BUS C	BUSCONNECTS D	-	E WORKS	5
ect							Údarás Nái	siúnta lompair Insport Authority		UGHAN & C'DONOVA	TYPSA	Drawing Title BALLYMUN / FING	LAS TO CITY CENTRE CO MAINLINE PLAN AND P		OR SCHEME	
2040 land's						Date 1	13/05/2022	Scale 1:500 @ A1 1:1000 @ A3		Checked EFD	Approved SMG		MAINLINE PLAN AND P	ROFILE		
						Projec	ct Code BCIDD	Originator Code ROT	QMS Code			Drawing File Name BCIDD-ROT-GEO_HV-030	4_ML_00-M2-CR-0001	Sheet Number 27 of 31	Status A	Rev M01



- Disclaimer a. © National Transport Authority (NTA) 2022. This drawing is confidential and the copyright in it is owned by NTA. This drawing must not be either loaned, copied or otherwise
- reproduced in whole or in part or used for any purpose without the prior permission of NTA.
- a) This drawing is to be used for the design element identified in the titlebox. Other information shown is to be considered indicative only. The drawing is to be read in conjunction with all other relevant design drawings.
- O.S. data used for plans are printed under © Ordnance Survey Ireland Government of Ireland. All rights reserved. Licence Number 2022/OSi_NMA_180 National Transport Authority. All elevations are in metres and relate to OSi Geoid Model (OSGM15) Malin Head. All Co-ordinates are in Irish
- GPS station. d. Information concerning the position of apparatus shown on this drawing is based on drawings supplied by the utility owners and/or the utility works contractor, whilst every care has been taken in the preparation of this drawing, positions should be taken as approximate and are intended for general guidance only and no representation is made by the NTA as to the accuracy, completeness, sufficiency or otherwise of this drawing and the position of the apparatus. The information contained herein does not purport to be comprehensive or final as the apparatus is subject to being altered and/or superceded. Recipients should not rely on this information. Any liabilities are hereby expressly disclaimed.

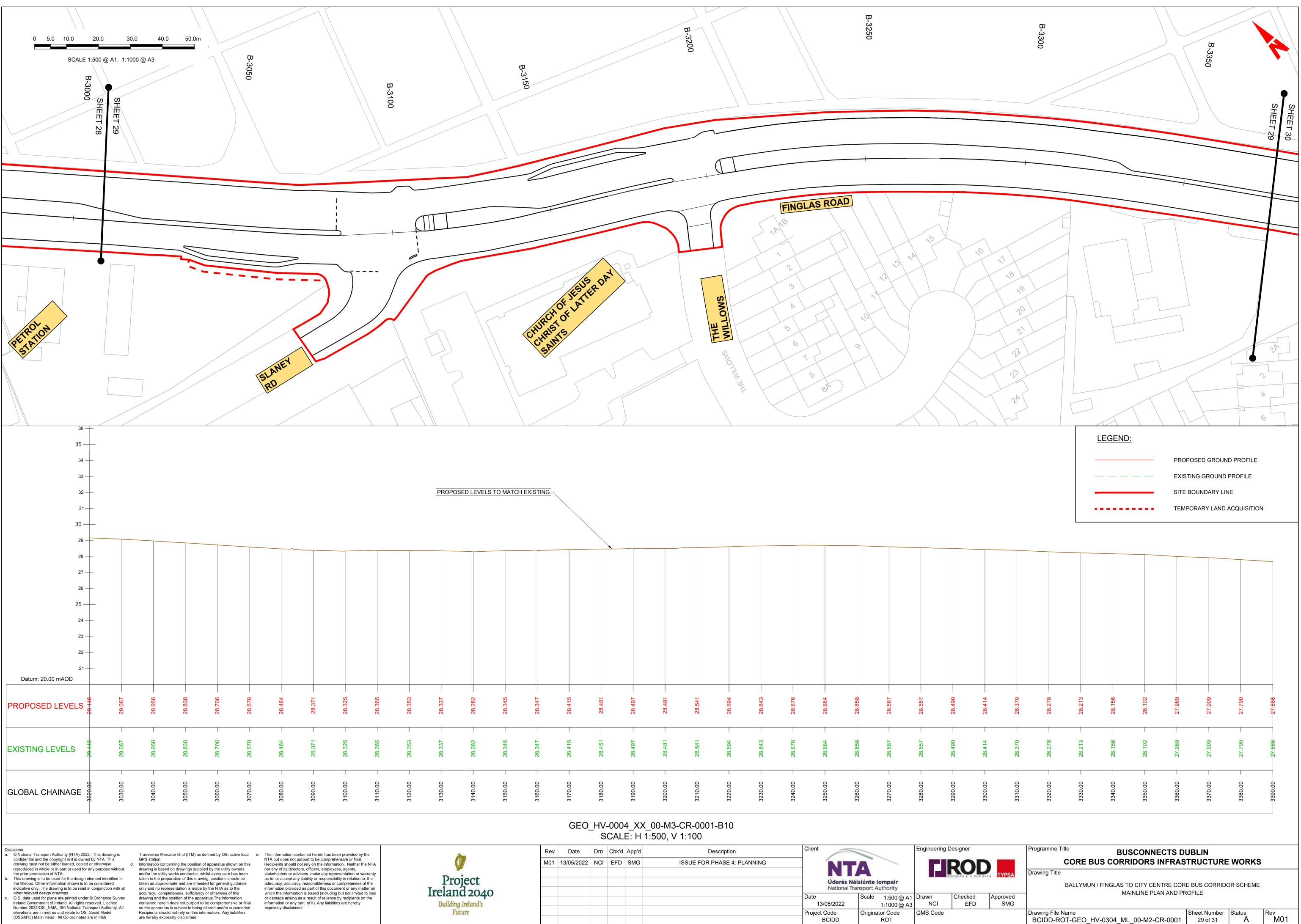
Transverse Mercator Grid (ITM) as defined by OSi active local e. The information contained herein has been provided by the NTA but does not purport to be comprehensive or final. Recipients should not rely on the information. Neither the NTA nor any of its directors, officers, employees, agents, stakeholders or advisers make any representation or warranty as to, or accept any liability or responsibility in relation to, the adequacy, accuracy, reasonableness or completeness of the information provided as part of this document or any matter on which the information is based (including but not limited to loss or damage arising as a result of reliance by recipients on the information or any part of it). Any liabilities are hereby

expressly disclaimed.



B-2750				Centerer Centerer	B-2800				B-2850				B-2900				NIN-LIMB NSMJO B-2950					R-3000 SHEET 28	CHEET 29
			PROF	POSED LEVE		FINGL																STAT.OL	NO
21.129	21.526	21.941	22.413	22.891	23.392	23.882	24.344	24.847	25.330	25.784	26.273	26.718	27.134	27.590	28.343	28.623	28.847	29.044	29.144	29.220	29.243	29.218	29.146
21.129	21.526 -	21.941	22.413	22.891	23.392	23.882	24.344	24.847 —	25.330	25.784	26.273	26.718	27.134	27.590 -	28.001	28.623	28.847	29.044	29.144	29.220	29.243	29.218	29.146
2780.00	2790.00	2800.00	2810.00	2820.00	2830.00	2840.00	2850.00 -	2860.00	2870.00	2880.00	2890.00	2900.00	2910.00	2920.00	2930.00 - 2940.00 - 2940.00	2950.00	2960.00	2970.00	2980.00	2990.00	3000.00	3010.00	3020.00
ct :040 nd's	Re		Drn Cl	ALE: H 1	:500, V		escription	ANNING		Údarás	al Transpor Scal	ta lompair rt Authority	1 Drawn		Approved	Programme T Drawing Title	CORE B	US CORF	TO CITY CEN AINLINE PLA	NFRAST	RUCTUF	RE WORKS	

B-2750				Cemerer Cemerer	B-2800				B-2850				B-2900				MINANSETS B-2950				B-2-0	5 3000 SHEET 28	CHEET 29
						FINGL	AS ROA	D														STATIOL STATIOL	MO
21.129	21.526	21.941	PROPC	DSED LEVEL	S TO MATC	CH EXISTING	24.344	24.847	25.330	25.784	26.273	26.718	27.134	27.590	28.343	28.623	28.847	29.044	29.144	29.220	29.243	29.218	146
	I				1		1	1								I						Ι	
21.129	- 21.526	21.941	- 22.413	22.891	- 23.392	- 23.882	- 24.344	- 24.847	- 25.330	25.784	- 26.273	- 26.718	- 27.15	- 27.590	28.001	- 28.623	- 28.847		- 29.144	29.220	- 29.243	29.218	29.14
00.0822 t 040	00 [.] 0622 Rev M01	Date	Drn Chk 2 NCI EFI	LE: H 1: 'd App'd	500, V	1:100 De	escription PHASE 4: PLA	00.09 87		Client Údarás I National Date 13/05/2022 Project Code	Náisiúnta Io Transport Au Scale	1:500 @ A1 1:1000 @ A3	Drawn	Checked I EFD	OO.00 CNOVAN TYPSA Approved SMG	Programme Drawing Title	BALLYMUN	JS CORR	DORS I	ITRE CORE N AND PRO	RUCTUR	DOR SCHEME	

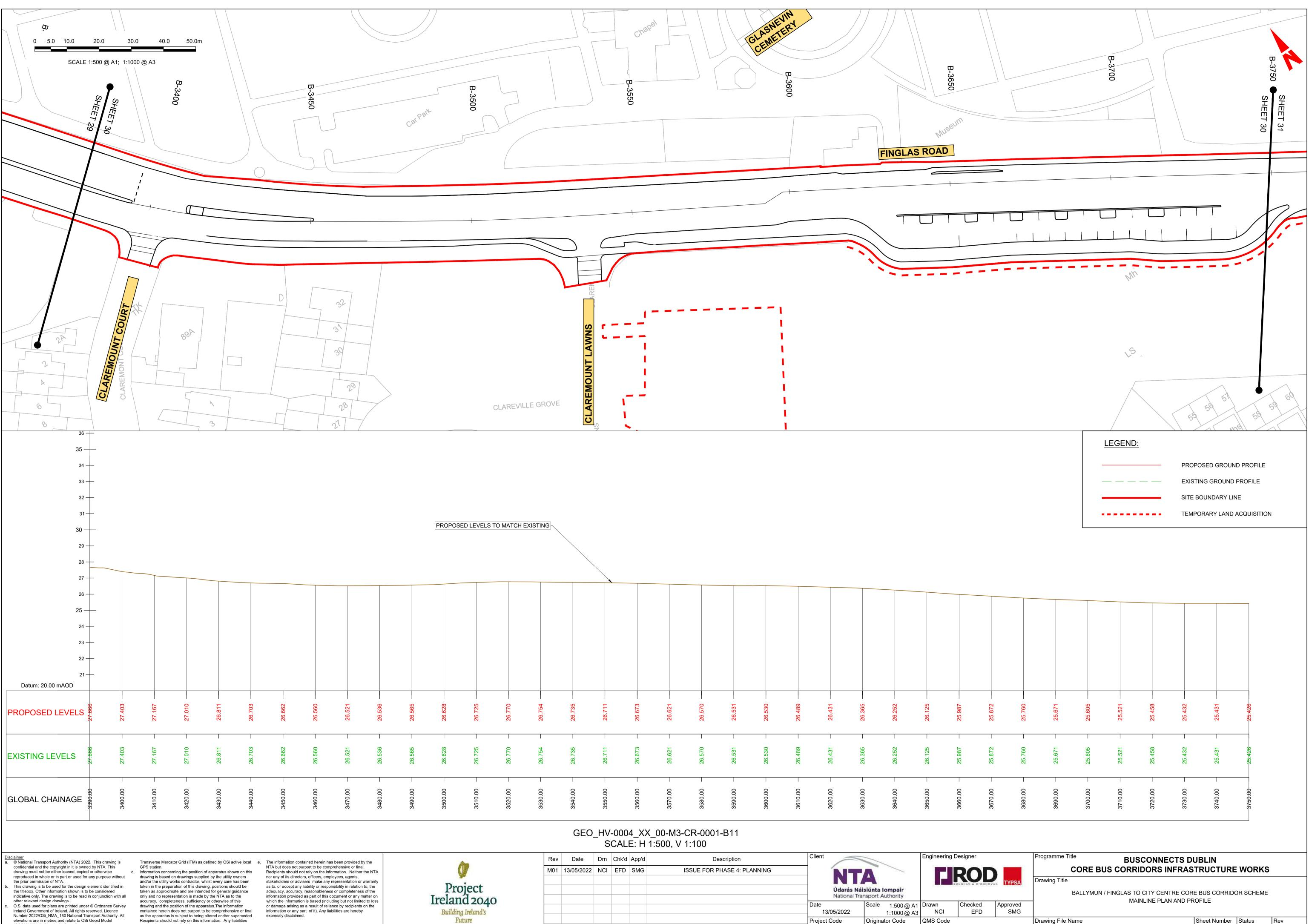




VELS TO MATCH EXISTING	

707.07	28.345 -	28.347 -	28.415 -	28.451 -	28.497 -	28.481 -	28.541 -	28.594 -	28.643 -	28.676 -	28.684 -	28.658 -	28.587 -	28.557 -	28.490 -	28.414 -
202.0	28.345	28.347	28.415	28.451	28.497 —	28.481	28.541	28.594	28.643	28.676	28.684	28.658	28.587 -	28.557	28.490	28.414
J	Т	Т	Т	Ň	я Т	й — — —	Ň	й — — —	∽ 	Г Г	~~~~~~~~~~~~~~~~~~~~~~~~~~~~~~~~~~~~~~	~~~~~~~~~~~~~~~~~~~~~~~~~~~~~~~~~~~~~~	я — — —	й — — —	я Т	<u> </u>
	3150.00	3160.00	3170.00	3180.00	3190.00	3200.00	3210.00	3220.00	3230.00	3240.00	3250.00	3260.00	3270.00	3280.00	3290.00	3300.00

Rev Date Drn Chk'd Ap	d Description	Client	Engineering Designer
M01 13/05/2022 NCI EFD SM	G ISSUE FOR PHASE 4: PLANNING	NTA	FIROD
		Údarás Náisiúnta Iompair National Transport Authority	ROUGHAN & O'DONOVA
2040 md's		Date Scale 1:500 @ A1 13/05/2022 1:1000 @ A3	
		Project Code Originator Code BCIDD ROT	QMS Code



- elevations are in metres and relate to OSi Geoid Model (OSGM15) Malin Head. All Co-ordinates are in Irish
- Recipients should not rely on this information. Any liabilities



2	26.770	26.754	26.735	26.711	26.673	26.621	26.570	26.531	26.530	26.489	26.431	26.365	26.252	26.125	25.987	25.872
ì	56	26	26	56	26	56	56	56	56	56	56	56	26	56	55	26
	26.770	26.754	26.735	26.711	26.673	26.621	26.570	26.531	26.530	26.489	26.431	26.365	26.252	26.125	25.987	25.872
í	56	56	56	50	50	й	3	50	30	50	50	50	30	56	5	33
			I	I	I	I	Ι	I	I	I		I	I	Ι	Ι	
0	3520.00	3530.00	3540.00	3550.00	3560.00	3570.00	3580.00	3590.00	3600.00	3610.00	3620.00	3630.00	3640.00	3650.00	3660.00	3670.00
200	352	353	354	355	356	357	358	359	360	361	362	363	364	365	366	367

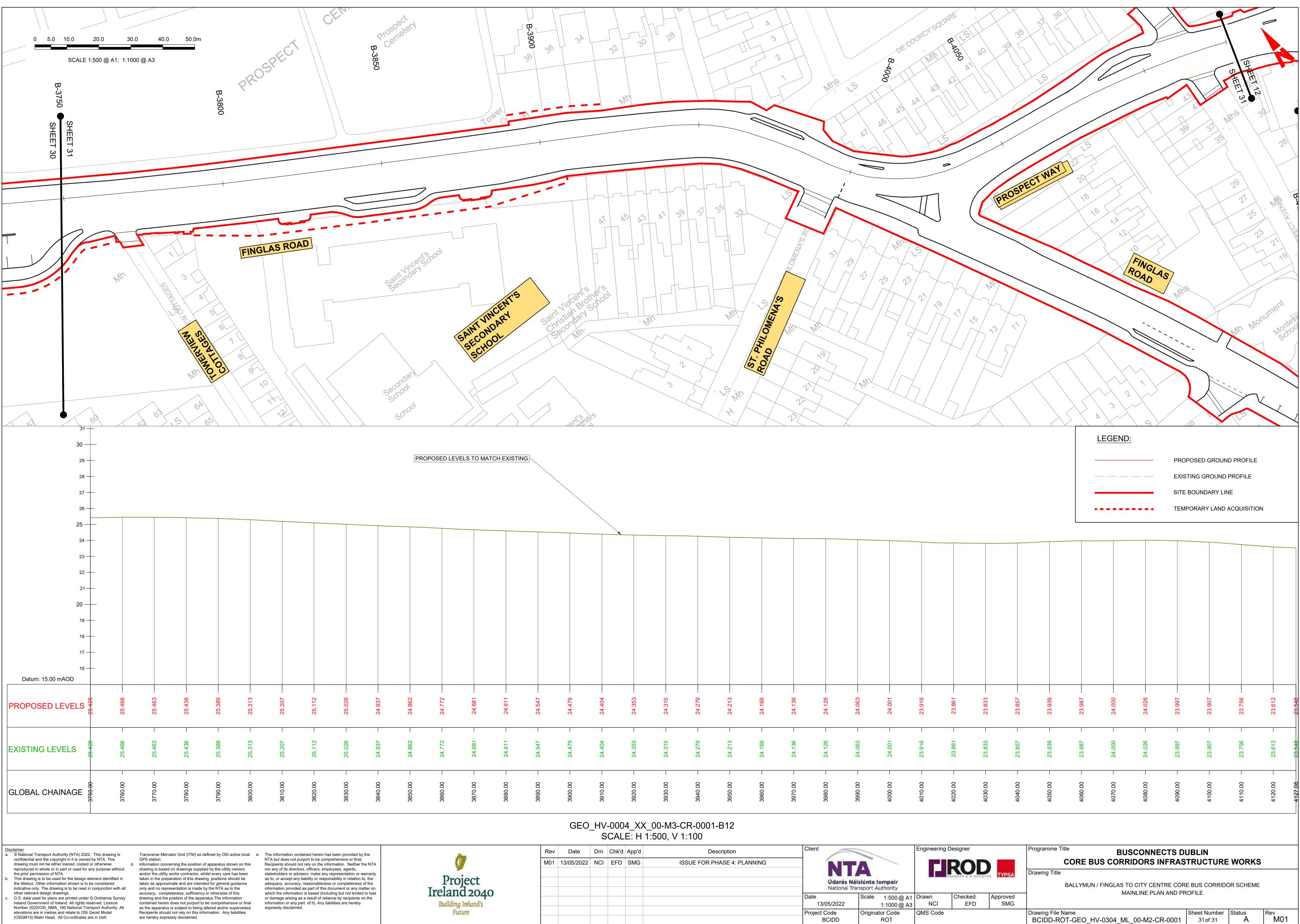
	Rev	Date	Drn	Chk'd	App'd	Description	Client				Engineering D	esigner
ct	M01	13/05/2022	NCI	EFD	SMG	ISSUE FOR PHASE 4: PLANNING		NT. Údarás Nái:	A siúnta I	ompair	RO	
2040 Ind's							Date 13/0	National Tran				Checked EFD
							Project C B	Code CIDD	Origina		QMS Code	

BCIDD-ROT-GEO_HV-0304_ML_00-M2-CR-0001

M01

Α

30 of 31





O MATC	CHEXISTING															
24.001	24.611 —	24.547 —	24.479 —	24.404	24.353 —	24.315	24.279 —	24.213	24.169 —	24.136	24.126	24.063	24.001	23.916	23.861 —	23.833
24.001	24.611	24.547	24.479	24.404	24.353	24.315 -	24.279	24.213	24.169	24.136	24.126	24.063	24.001	23.916	23.861	23.833
2010:00	3880.00	3890.00	3900.00	3910.00	3920.00	3930.00	3940.00	3950.00	3960.00	3970.00	3980.00	3990.00	4000.00	4010.00	4020.00	4030.00

	Rev	Date	Drn	Chk'd	App'd	Description	Client				Engineering D	esigner
ct	M01	13/05/2022	NCI	EFD	SMG	ISSUE FOR PHASE 4: PLANNING		Údarás Nái National Trar			R	
2040 Ind's							Date 13/	05/2022	Scale	1:500@A1 1:1000@A3	Drawn NCI	Checked EFD
							Project (E	Code 3CIDD	Origina	itor Code ROT	QMS Code	I



Disclaimer a. © National Transport Authority (NTA) 2022. This drawing is confidential and the copyright in it is owned by NTA. This drawing must not be either loaned, copied or otherwise

reproduced in whole or in part or used for any purpose without the prior permission of NTA. This drawing is to be used for the design element identified in

the titlebox. Other information shown is to be considered indicative only. The drawing is to be read in conjunction with all other relevant design drawings.

O.S. data used for plans are printed under © Ordnance Survey Ireland Government of Ireland. All rights reserved. Licence Number 2022/OSi_NMA_180 National Transport Authority. All elevations are in metres and relate to OSi Geoid Model (OSGM15) Malin Head. All Co-ordinates are in Irish

GPS station. d. Information concerning the position of apparatus shown on this drawing is based on drawings supplied by the utility owners and/or the utility works contractor, whilst every care has been taken in the preparation of this drawing, positions should be taken as approximate and are intended for general guidance only and no representation is made by the NTA as to the

accuracy, completeness, sufficiency or otherwise of this drawing and the position of the apparatus. The information contained herein does not purport to be comprehensive or final as the apparatus is subject to being altered and/or superceded. Recipients should not rely on this information. Any liabilities are hereby expressly disclaimed.

Transverse Mercator Grid (ITM) as defined by OSi active local e. The information contained herein has been provided by the NTA but does not purport to be comprehensive or final. Recipients should not rely on the information. Neither the NTA nor any of its directors, officers, employees, agents, stakeholders or advisers make any representation or warranty as to, or accept any liability or responsibility in relation to, the adequacy, accuracy, reasonableness or completeness of the information provided as part of this document or any matter on which the information is based (including but not limited to loss or damage arising as a result of reliance by recipients on the information or any part of it). Any liabilities are hereby expressly disclaimed.



31.501	31.283	31.198	31.305	31.588	31.959	32.328	32.648	32.889	33.040	33.089	33.069 33.055
31.501	31.283	31.198	31.305	31.588	31.959	32.328	32.648	32.889	33.040	33.089	33.069 33.055
00.06	100.00	110.00	120.00	130.00 —	140.00	150.00	160.00	170.00	180.00 —	190.00	200.00

GEO_HV-0304_SR_01-M3-CR-0001-C01 LONGITUDINAL SECTION SCALE: H 1:500,V 1:100

	RevDateDrnChk'dApp'dM0113/05/2022NCIEFDSMG	Description ISSUE FOR PHASE 4: PLANNING	Client		Engineering [Designer ROD		Programme Title BUSCONNECTS D CORE BUS CORRIDORS INFRAS		WORKS	5
ct			Údarás Ná	isiúnta lompair ansport Authority		SUGHAN & C'DONOVA	TYPSA	Drawing Title BALLYMUN / FINGLAS TO CITY C			
2040 and's			Date 13/05/2022	Scale 1:1000@A1 1:2000@A3		Checked EFD	Approved SMG	- MAINLINE PLAN AND PI	KOFILE		
			Project Code BCIDD	Originator Code ROT	QMS Code		•	Drawing File Name BCIDD-ROT-GEO_HV-0304_SR_00-M2-CR-0001	Sheet Number 01 of 03	Status S3	Rev M01

- Disclaimer a. © National Transport Authority (NTA) 2022. This drawing is confidential and the copyright in it is owned by NTA. This drawing must not be either loaned, copied or otherwise
- reproduced in whole or in part or used for any purpose without the prior permission of NTA. This drawing is to be used for the design element identified in
- the titlebox. Other information shown is to be considered indicative only. The drawing is to be read in conjunction with all other relevant design drawings.
- O.S. data used for plans are printed under © Ordnance Survey Ireland Government of Ireland. All rights reserved. Licence Number 2022/OSi_NMA_180 National Transport Authority. All elevations are in metres and relate to OSi Geoid Model (OSGM15) Malin Head. All Co-ordinates are in Irish
- d. Information concerning the position of apparatus shown on this drawing is based on drawings supplied by the utility owners and/or the utility works contractor, whilst every care has been taken in the preparation of this drawing, positions should be taken as approximate and are intended for general guidance only and no representation is made by the NTA as to the accuracy, completeness, sufficiency or otherwise of this drawing and the position of the apparatus. The information

GPS station.

Transverse Mercator Grid (ITM) as defined by OSi active local e. The information contained herein has been provided by the

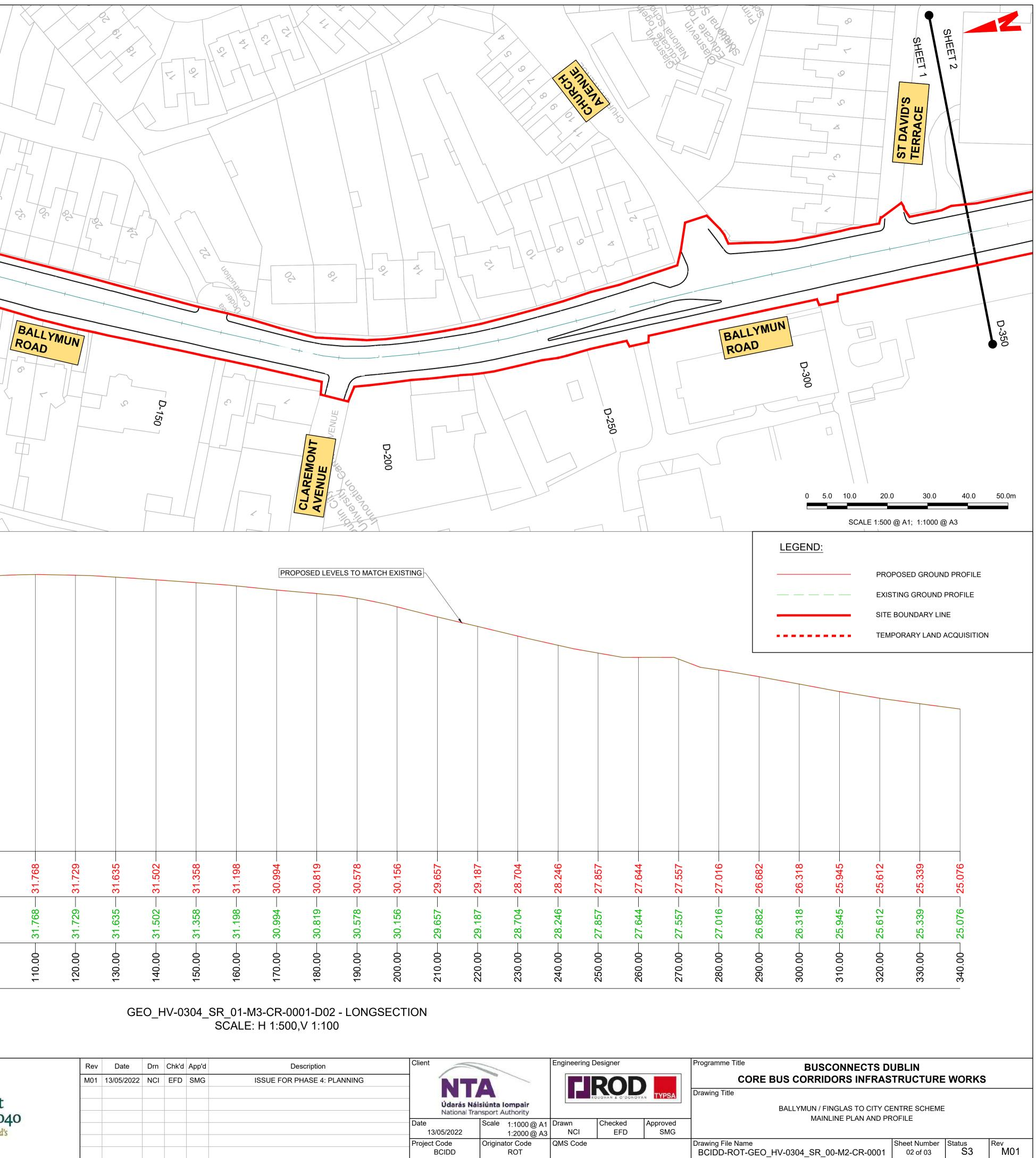
contained herein does not purport to be comprehensive or final as the apparatus is subject to being altered and/or superceded. Recipients should not rely on this information. Any liabilities are hereby expressly disclaimed.

NTA but does not purport to be comprehensive or final. Recipients should not rely on the information. Neither the NTA nor any of its directors, officers, employees, agents, stakeholders or advisers make any representation or warranty as to, or accept any liability or responsibility in relation to, the adequacy, accuracy, reasonableness or completeness of the information provided as part of this document or any matter on which the information is based (including but not limited to loss or damage arising as a result of reliance by recipients on the

information or any part of it). Any liabilities are hereby

expressly disclaimed.





	Rev	Date	Drn	Chk'd	App'd	Description	Client			Engineering D	esigner
	M01	13/05/2022	NCI	EFD	SMG	ISSUE FOR PHASE 4: PLANNING		NT			ROD
ct									siúnta lompair Isport Authority	RO	UGHAN & O'DONOV
2040 and's							Date 13/0	5/2022	Scale 1:1000@A1 1:2000@A3	Drawn NCI	Checked EFD
							Project C B	ode CIDD	Originator Code ROT	QMS Code	

BCIDD-ROT-GEO_HV-0304_SR_00-M2-CR-0001

M01



- <u>Disclaimer</u> a. © National Transport Authority (NTA) 2022. This drawing is confidential and the copyright in it is owned by NTA. This drawing must not be either loaned, copied or otherwise
- reproduced in whole or in part or used for any purpose without the prior permission of NTA. This drawing is to be used for the design element identified in
- the titlebox. Other information shown is to be considered indicative only. The drawing is to be read in conjunction with all other relevant design drawings.
- O.S. data used for plans are printed under © Ordnance Survey Ireland Government of Ireland. All rights reserved. Licence Number 2022/OSi_NMA_180 National Transport Authority. All elevations are in metres and relate to OSi Geoid Model (OSGM15) Malin Head. All Co-ordinates are in Irish
- GPS station. d. Information concerning the position of apparatus shown on this drawing is based on drawings supplied by the utility owners and/or the utility works contractor, whilst every care has been taken in the preparation of this drawing, positions should be taken as approximate and are intended for general guidance only and no representation is made by the NTA as to the accuracy, completeness, sufficiency or otherwise of this drawing and the position of the apparatus. The information contained herein does not purport to be comprehensive or final as the apparatus is subject to being altered and/or superceded. Recipients should not rely on this information. Any liabilities

Transverse Mercator Grid (ITM) as defined by OSi active local e. The information contained herein has been provided by the NTA but does not purport to be comprehensive or final. Recipients should not rely on the information. Neither the NTA nor any of its directors, officers, employees, agents, stakeholders or advisers make any representation or warranty as to, or accept any liability or responsibility in relation to, the adequacy, accuracy, reasonableness or completeness of the information provided as part of this document or any matter on which the information is based (including but not limited to loss or damage arising as a result of reliance by recipients on the information or any part of it). Any liabilities are hereby expressly disclaimed.

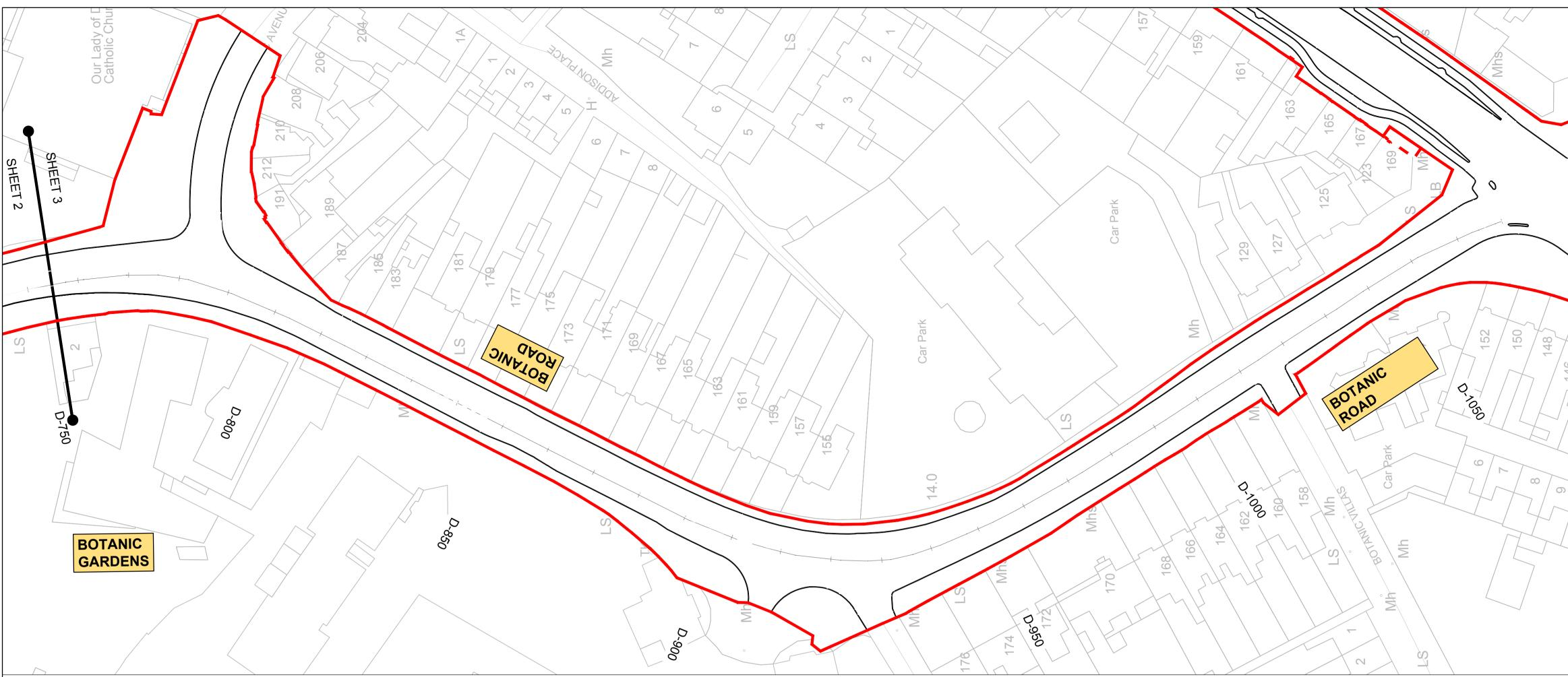


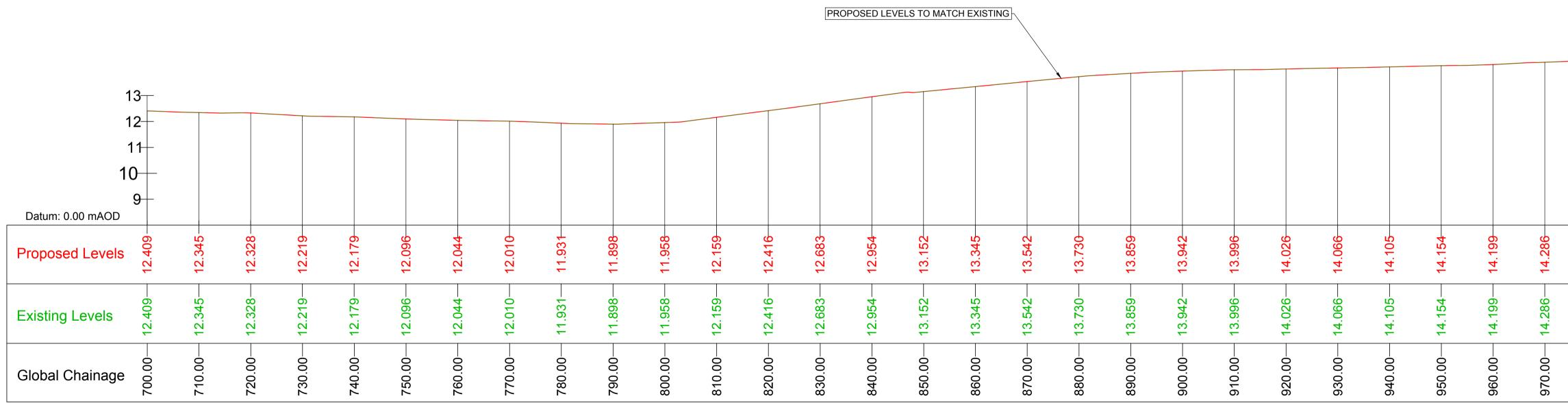
GEO_HV-0304_SR_01-M3-CR-0001-D03 - LONGSECTION SCALE: H 1:500,V 1:100

	Rev	Rev Date		Drn	Chk'd	ddy r	'd	Description		Client	nt		Designer		Programme Title BUSCONNECTS DUBLIN				
	M01	13/05/	2022	NCI	EFD	SMG	G	ISSUE FOR PHASE 4: PLANNIN	G	NTA					CORE BUS CORRIDORS INFRASTRUCTURE WORKS				
ect 2040 land's								Údarás Náisiúnta Iompair National Transport Authority		ROUGHAN 2 C'DONOVAN TYPSA			Drawing Title BALLYMUN / FINGLAS TO CITY	I					
										Date 13/05/2022	Scale 1:1000@A1 1:2000@A3		Checked EFD	Approved SMG	MAINLINE PLAN AND PROFILE				
										Project Code BCIDD	Originator Code ROT	QMS Code		•	Drawing File Name BCIDD-ROT-GEO_HV-0304_SR_00-M2-CR-0001	Sheet Number 03 of 03	Status S3	Rev M01	

DO NOT SCALE USE FIGURED DIMENSIONS ONLY

13.0	13.4	13.0	5.8	2.6	2.0	2.6	2.5	2.4	2.4	
13.998—	13.493	13.079	12.835	12.698	12.642	12.668	12.544	12.460	12.409	
610.00	620.00	630.00	640.00	650.00	660.00	670.00	680.00	690.00	200.00	
		rogramme Ti	tla							





- Disclaimer a. © National Transport Authority (NTA) 2022. This drawing is confidential and the copyright in it is owned by NTA. This drawing must not be either loaned, copied or otherwise
- reproduced in whole or in part or used for any purpose without the prior permission of NTA. This drawing is to be used for the design element identified in
- the titlebox. Other information shown is to be considered indicative only. The drawing is to be read in conjunction with all other relevant design drawings.
- O.S. data used for plans are printed under © Ordnance Survey Ireland Government of Ireland. All rights reserved. Licence Number 2022/OSi_NMA_180 National Transport Authority. All elevations are in metres and relate to OSi Geoid Model (OSGM15) Malin Head. All Co-ordinates are in Irish
- d. Information concerning the position of apparatus shown on this drawing is based on drawings supplied by the utility owners and/or the utility works contractor, whilst every care has been taken in the preparation of this drawing, positions should be taken as approximate and are intended for general guidance only and no representation is made by the NTA as to the accuracy, completeness, sufficiency or otherwise of this

GPS station.

drawing and the position of the apparatus. The information contained herein does not purport to be comprehensive or final as the apparatus is subject to being altered and/or superceded. Recipients should not rely on this information. Any liabilities are hereby expressly disclaimed.

Transverse Mercator Grid (ITM) as defined by OSi active local e. The information contained herein has been provided by the NTA but does not purport to be comprehensive or final. Recipients should not rely on the information. Neither the NTA

nor any of its directors, officers, employees, agents, stakeholders or advisers make any representation or warranty as to, or accept any liability or responsibility in relation to, the adequacy, accuracy, reasonableness or completeness of the information provided as part of this document or any matter on which the information is based (including but not limited to loss or damage arising as a result of reliance by recipients on the information or any part of it). Any liabilities are hereby expressly disclaimed.



GEO_HV-0304_SR_01-M3-CR-0001-D04 LONGITUDINAL SECTION SCALE: H 1:500,V 1:100

ct	Rev	Date	Drn	Chk'd	App'd	Description	Client			Engineering D	Designer	
	M01	13/05/2022	NCI	EFD	SMG	G ISSUE FOR PHASE 4: PLANNING	Údarás Náisiúnta Iompain National Transport Authority					
2040 and's							Date 13/05/2	Sc		Drawn NCI	Checked EFD	Appr
							Project Code BCID		ginator Code ROT	QMS Code		ł
		•						DO NOT S	CALE USE FIGU	JRED DIME	NSIONS ON	ILY

